Stormwater Pollution Prevention Plan

Prepared for:



JW Aluminum, Inc. 777 Tyler Road Russellville, Arkansas 72802

April 2023



Table of Contents

1.	FACILITY DESCRIPTION AND CONTACT INFORMATION1
1.1.	Facility Information1
1.2.	Contact Information/Responsible Parties2
1.3.	Stormwater Pollution Prevention Team
1.4.	Activities at the Facility3
1.5.	General Location Map3
1.6.	Site Map4
2.	POTENTIAL POLLUTANT SOURCES
2.1.	Industrial Activity and Associated Pollutants5
2.2.	Spills and Leaks5
2.3.	Unauthorized Non-Stormwater Discharges6
2.4.	Salt Storage and Pavement De-icing6
2.5.	Sampling Data Summary6
3.	BEST MANAGEMENT PRACTICES8
3.1.	Minimize Exposure9
3.2.	Good Housekeeping9
3.3.	Maintenance10
3.4.	Spill Prevention and Response11
3.5.	Erosion and Sediment Controls12
3.6.	Management of Runoff13
3.7.	Salt Storage Piles and Pavement De-icing13
3.8.	Employee Training13
3.9.	Non-Stormwater Discharges14
3.10.	Waste, Garbage and Floatable Debris14
3.11.	Dust Generation and Vehicle Tracking of Industrial Materials14
4.	SCHEDULES AND PROCEDURES FOR MONITORING16
4.1.	Parameter Benchmark Monitoring16
4.2.	Effluent Limitations Guidelines Monitoring16
4.3.	Impaired Waters Monitoring16
4.4.	Required ADEQ Monitoring16



5.	INSPECTIONS17
5.1.	Visual Site Inspections17
5.2.	Comprehensive Site Compliance Evaluations17
6.	SWPPP CERTIFICATION19
7.	SWPPP MODIFICATIONS

Figures

- Figure 1 General Location Map
- Figure 2 Site Map

Appendices

- Appendix A NPDES General Permit for Storm Water Discharges Associated with Industrial Activities
- Appendix B Certification Notice of Intent (NOI) for Stormwater Discharges Associated with Industrial Activities
- Appendix C ADEQ Coverage Certification Letter
- Appendix D Employee Training Record
- Appendix E Non-Stormwater Discharge Evaluation
- Appendix F Visual Site Inspection Form
- Appendix G Comprehensive Site Compliance Evaluation Form
- Appendix H Stormwater Annual Report Form
- Appendix I Summary of Sampling Data



1.1. Facility Information

JW Aluminum, Inc. (JW) is eligible to discharge stormwater from their facility (Facility) under the NPDES General Permit Coverage No. ARR000000 for Stormwater Discharges Associated with Industrial Activity (General Permit). A copy of the General Permit is provided in Appendix A. JW requested certification under the re-issued General Permit by submission to the Arkansas Department of Environmental Quality (ADEQ) of the Notice of Intent (NOI) form provided in Appendix B. ADEQ's Coverage Certification Letter in reply to JW is provided in Appendix C.

This Stormwater Pollution Prevention Plan (SWPPP) addresses requirements of Part 4 of the General Permit.

Name of Facility: <u>JW Aluminum, Inc.</u> Street: <u>777 Tyler Road</u> City: <u>Russellville</u>	State: <u>AR</u>	ZIP Code: <u>72802</u>
County or Similar Subdivision: Pope Permit Tracking Number: ARR00B887 AFIN	58-00272	
Latitude/Longitude (Use one of three possible for	ormats, and s	specify method)
Latitude: 35 15' 59"	Longitude:	-93 05' 6″
Method for determining latitude/longitude (chec	k one):	
 □ USGS topographic map (specify scale: □ Other (please specify): <u>Google Earth</u>)	GPS
Is the facility located in Indian Country? Ves		🖂 No
If yes, name of Reservation, or if not part of a R not applicable	eservation, i	ndicate "not applicable."
Is this facility considered a Federal Facility?	Yes	s 🛛 No
Estimated area of industrial activity at site expos	sed to storm	vater: <u>55.75</u> (acres)
Discharge Information		
Does this facility discharge stormwater into an M	1S4? 🗌 Yes	🖂 No
If yes, name of MS4 operator: <u>NA</u>		
Name(s) of water(s) that receive stormwater fro Whig Creek to the Arkansas River	m your facili	ty <u>unnamed stream to</u>
Are any of your discharges directly into any segu	ment of an "i	mpaired" water?



🗌 Yes 🔀 No

If Yes, identify name of the impaired water (and segment, if applicable):

Identify the pollutant(s) causing the impairment:

For pollutants identified, which do you have reason to believe will be present in your discharge?

For pollutants identified, which have a completed TMDL?

Are any of your stormwater discharges subject to effluent guidelines?

🗌 Yes 🛛 No

If Yes, which guidelines apply?

Primary SIC Code or 2-letter Activity Code: <u>3353 – Aluminum Sheet, Plate, and Foil</u> Identify your applicable sector and subsector: <u>Sector F, Subsector F3</u>

1.2. Contact Information/Responsible Parties

Facility General Manager and SWP3 Contact: Kole Gray

Name: JW Aluminum, Inc.

Address: 777 Tyler Road

City, State, Zip Code: Russellville, AR 72802

Telephone Number: (479) 858-6755

Email address: kolegray@jwaluminum.com

Staff Names	Individual Responsibilities
Kole Gray	Signature authority, ensures implementation of the SWPPP
Robbie Getsinger	Responsible for training, inspections, sampling and maintaining records

1.3. Stormwater Pollution Prevention Team

1.4. Activities at the Facility

JW Aluminum's Russellville facility has been in operation since 1997. Wellspring Capital Management is the current owner of JW Aluminum, Inc. The Russellville facility manufactures specialty flat-rolled aluminum products including "fin stock" used by the heating and cooling industry.

JW Aluminum Russellville plant consists of a Melter, Holder, Molder, Cold Mill, Foil Mill, and Annealing Ovens. Additionally, there is space for receiving rolls of aluminum; the core room, where aluminum foil is allowed to cool; a packing and shipping area; a bearing maintenance area; general maintenance; and motor rooms, oil handling rooms, tank farm, and offices.

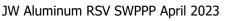
Prime and scrap aluminum is melted in natural gas/ propane fired furnaces. Molten metal is then transferred to holding furnaces for degassing before being directed to sheet casters where the molten material is formed into coils of aluminum sheet. The coils are then moved to rolling mills where the thickness or gauge of the aluminum sheet is reduced to meet customer specifications. During the rolling process, oil is applied to the sheet for lubrication. The rolling oil (Linpar) is re-circulated through one of three oil pits. After the rolling mills, aluminum sheet coils are sent to annealing furnaces. Following annealing, sheet coils are slit to customer specifications. After this the product is sent to packaging and shipping.

Dirty oil from the rolling mills is filtered and distilled at the tank farm. Nonrecyclable oil is stored on site and disposed of properly utilizing an outside contractor. In addition to the oil stream, JW Aluminum disposes of wastewater utilizing an outside contractor.

The JW Aluminum facility is not located within a Municipal Separate Storm Sewer System (MS4).

1.5. General Location Map

As shown on the Location Map (Figure 1) JW Aluminum Russellville is located at 777 Tyler Road, Russellville, 72802 in Pope County, Arkansas.



1.6. Site Map

A site layout map of the JW Aluminum facility is provided as Figure 2. The figure shows the following:

- 1. the size of the property in acres;
- 2. the location and extent of significant structures and impervious surfaces;
- 3. directions of stormwater flow (use arrows);
- 4. locations of all existing structural control measures;
- 5. locations of all receiving waters in the immediate vicinity the JW Aluminum facility,
- 6. locations of all stormwater conveyances including ditches, pipes, and swales;
- 7. locations of potential pollutant sources
- 8. locations of all stormwater monitoring points;
- locations of stormwater inlets and outfalls, with a unique identification code for each outfall (e.g., Outfall No. 1, No. 2, etc.), indicating if JW Aluminum is treating one or more outfalls as "substantially identical" and an approximate outline of the areas draining to each outfall with an indication of the applicable Sector(s) for each outlined area;
- 10. municipal separate storm sewer systems, where your stormwater discharges to them;
- 11. locations and descriptions of all non-stormwater discharges identified
- 12. locations of the following activities exposed to precipitation:
 - fueling stations;
 - vehicle and equipment maintenance and/or cleaning areas;
 - loading/unloading areas;
 - locations used for the treatment, storage, or disposal of wastes;
 - liquid storage tanks;
 - processing and storage areas;
 - immediate access roads and rail lines used or traveled by carriers of raw materials, manufactured products, waste material, or by-products used or created by the facility;
 - transfer areas for substances in bulk; and machinery; and
 - locations and sources of run-on to the site that contains significant quantities of pollutants from adjacent property.



2. Potential Pollutant Sources

2.1. Industrial Activity and Associated Pollutants

Given the nature of the manufacturing processes at JW Aluminum, the majority of operations takes place inside and are not exposed to storm events. The industrial materials or activities and associated potential pollutants identified as having the most potential to impact stormwater runoff are detailed in the table below:

Industrial Activity	Potential Poluutants	Potentially Impacted Outfall
Shipping/Receiving	Metal, residual oils	Outfall 1
Casthouse Emergency Generator	Diesel Fuel	Outfall 2
Scrapyard	Metals	Outfall 2
Tank Farm	Oils, Linpar	Outfall 2
Nitrogen Generating Plant	NA	Outfall 2
Monsanto Mist Eliminator	Residual oils	Outfall 1

Industrial Activity Exposed to Stormwater

2.2. Spills and Leaks

JW Aluminum has had no significant spills or leaks of oil, toxic, or hazardous pollutants that occurred at exposed areas, or that drained to a stormwater conveyance in the 3 years prior to the certification date of this SWPPP. Should a significant spill or leak of oil, toxic, or hazardous pollutant occur, JW Aluminum will meet all reporting and recordkeeping requirements. In the event of a spill or leak, spill prevention and response procedures will be evaluated to determine if the planned response was adequate and modified (if necessary) with expanded practices to minimize the potential for future spills. In addition, details of any leak or spill event that would occur shall be recorded on a JW Aluminum's Incident Investigation Form and kept in the JW Aluminum Environmental files.

Description of Past Spills/Leaks

Date	Description
N/A	None to date





2.3. Unauthorized Non-Stormwater Discharges

The Operator must eliminate non-stormwater discharges not authorized by an NPDES permit. The following non-stormwater discharges may occur at JW Aluminum as authorized in Part 1.6 of the IGP:

- Discharges from emergency/unplanned fire-fighting activities;
- Fire hydrant flushing;
- Potable water sources, including water line flushing;
- Runoff from irrigation using non-process water;
- Landscape watering, provided all pesticides, herbicides, and fertilizer have been applied in accordance with the approved labeling;
- Routine external building washdown which does not use detergents
- Pavement wash waters where spills or leaks of toxic or Hazardous materials have not occurred (unless all spilled material has been removed) and where detergents are not used;
- Air compressor condensate;
- Steam condensate;
- Uncontaminated condensate from air conditioners, coolers, and other compressors and from the outside storage of refrigerated gases or liquids (such as the discharge of thawed condensate from the surface of liquid nitrogen tanks stored outdoors);
- Incidental windblown mist from cooling towers that collects on rooftops or adjacent portions of your facility, but not intentional discharges from the cooling tower (e.g. piped cooling tower blowdown or drains);
- Uncontaminated ground water or spring water (provided the provisions of Part 1.6 of the IGP are met);
- Foundation and footing drains where flows are not contaminated with process materials such as solvents (provided the provisions of Part 1.6 of the IGP are met);
- Excavation dewatering (provided the provisions of Part 1.6 of the IGP are met);
- Non-process water used for dust suppression on roads

2.4. Salt Storage and Pavement De-icing

JW Aluminum does not maintain storage piles containing salt used for deicing or other commercial or industrial purposes and areas where deicing is expected to occur. Furthermore, the JW Aluminum facility does not do any pavement deicing activities.

2.5. Sampling Data Summary

As noted in the General Facility Information, JW Aluminum's SIC code is 3353. According to the IGP for this SIC code, JW Aluminum is subject to the monitoring requirements of Industrial Subsector F3 – Rolling, Drawing, and Extruding of Nonferrous Metals. JW Aluminum will keep a summary of all stormwater discharge sampling data in Appendix I.



Stormwater Pollution Prevention Plan JW Aluminum, Inc. - Russellville

<u>Benchmark Monitoring</u>: As noted in Part 3.4, Subsector F3, benchmark monitoring is required for pH, total suspended solids, total copper and total zinc.

<u>Effluent Limitations Guidelines Monitoring:</u> There are no effluent limitations guidelines monitoring requirements in Part 3.3 of the IGP for the JW Aluminum site.

<u>Impaired Waters Monitoring:</u> Stormwater from the JW Aluminum facility discharges to an unnamed tributary which discharges to Whig Creek and ultimately to the Arkansas River. Whig Creek is an impaired waterway that does not have an established TMDL. Per section 3.5 of the General Permit, ADEQ will notify JW if additional impaired waterway monitoring is required.

<u>Other Monitoring as Required by the Department:</u> JW Aluminum will conduct additional monitoring if required by ADEQ.



3. Best Management Practices

JW Aluminum must document the location and type of control measures installed and implemented on site to achieve the non-numeric effluent limits as listed in Part 2.1.2, and where applicable in Part 8, of the IGP including:

- Minimize exposure;
- Good housekeeping;
- Maintenance;
- Spill prevention and response procedures;
- Erosion and sediment controls;
- Management of runoff;
- Salt storage and pavement de-icing;
- Sector specific non-numeric effluent limits;
- Employee training;
- Non-stormwater discharges;
- Waste, garbage, and floatable debris; and
- Dust generation and vehicle tracking of industrial materials.

In addition, in accordance with Section 4.2.5 of the IGP JW Aluminum must document the control measures installed and implemented.

The selection, design, installation, and implementation of these control measures must be in accordance with good engineering practices and manufacturer's specifications. Note that a facility may deviate from a manufacturer's specification where justification is provided for such deviation and documentation is included of rational in the control measures section of this SWPPP that describes the facility's control measures. If following inspection, any control measures are not achieving the intended effect of minimizing pollutant discharges, JW Aluminum must modify the control measures as expeditiously as practicable.

A facility must consider the following when selecting and designing control measures:

- Preventing stormwater from encountering polluting materials is generally more effective and less costly than trying to remove pollutants from stormwater;
- Using control measures in combination is more effective than using control measures in isolation for minimizing pollutants in the stormwater discharge;
- Assessing the type and quantity of pollutants, including the potential to impact receiving water quality, is critical to designing effective control measures that will achieve the limits in the IGP;
- Minimizing impervious areas at JW Aluminum and infiltrating runoff onsite (including bioretention cells, green roofs, and pervious pavement, among other approaches) can reduce runoff and improve groundwater recharge and stream



base flows in local streams; although, care must be taken to avoid ground water contamination;

- Attenuating flow using open, vegetated swales and natural depressions can reduce in-stream impacts of erosive flows;
- Conserving and/or restoring riparian buffers will help protect streams from stormwater runoff and improve water quality; and
- Using treatment interceptors (e.g. swirl separators and sand filters) may be appropriate in some instances to minimize the discharge of pollutants.

3.1. Minimize Exposure

As noted in the IGP, the facility must minimize the exposure of manufacturing processing, and material storage areas (including loading and unloading, storage, disposal, cleaning, maintenance, and fueling operations) to rain, snow, snowmelt, and runoff by either locating these industrial materials and activities inside or protecting them with storm resistant coverings (although significant enlargement of impervious surface area is not recommended). In minimizing exposure, JW Aluminum should pay particular attention to the following:

- Use grading, berming, or curbing to prevent runoff of contaminated flows and divert run-on away from exposed manufacturing, processing, and material storage areas;
- Locate materials, equipment, and activities so that leaks are contained in existing containment and diversion systems (confine to storage of leaky or leak-prone vehicles and equipment awaiting maintenance to protected areas);
- Clean up spills and leaks promptly using dry methods (e.g. absorbents) to prevent the discharge of pollutants;
- Use drip pans and absorbents under or around leaky vehicles and equipment or store indoors where feasible;
- Use spill/overflow protection equipment;
- Drain fluids from equipment and vehicles prior to on-site storage or disposal;
- Perform all cleaning operations indoors, under cover, or in bermed areas that prevent runoff and run-on and also that capture any overspray; and
- Ensure that all wash water drains to a proper collection system (i.e. not the stormwater drainage system).

Discharges from vehicle and equipment washing, including tank cleaning operations, are not authorized by the IGP. Discharges of these wastewaters require coverage under a separate NPDES permit, approval for sanitary sewer disposal in accordance with industrial pretreatment requirements, or proper disposal with all applicable laws.

3.2. Good Housekeeping

Good housekeeping practices are designed to maintain a clean and orderly work environment. (Examples: keeping the drier blend containment area clean, keeping an



Stormwater Pollution Prevention Plan JW Aluminum, Inc. - Russellville

accurate inventory, sweeping paved areas and floors, properly maintaining repair facilities, etc.). This will reduce the potential for significant materials to come in contact with stormwater.

Lids of waste containers such as but not limited to dumpsters, trash cans, and roll-off boxes, should be kept closed when not in use or actively adding materials to the container. For containers with no lids and a potential to leak, JW Aluminum must ensure the discharge control measures are in place (secondary containment, treatment, etc.).

Good housekeeping is included in the routine checklist. The following good housekeeping practices are employed at this facility to prevent stormwater pollution:

- 1. Floors are swept on a regular basis (at least weekly).
- 2. Areas are cleared of litter and debris on a routine basis.
- 3. Work areas are kept well organized.
- 4. Drip pans or absorbent pads are used beneath leaking equipment and are periodically emptied or replaced.
- 5. An accurate inventory of materials is kept.
- 6. Curbing and containment devices for leaks are regularly inspected and repaired.
- 7. Employees are provided training on good housekeeping, and signs are posted promoting good housekeeping.
- 8. Inventory is stored properly.
- 9. Suitable materials are provided near locations where spills might easily occur, and spills are cleaned up immediately.

3.3. Maintenance

Preventive maintenance involves the regular inspection and testing of facility equipment, stormwater management devices (e.g., storm drains, ditches, and other structural BMPs), and operational systems. These inspections will help to uncover conditions that might lead to a release of materials, thus allowing time for maintenance to prevent such a release.

As part of their preventive maintenance schedule, JW Aluminum currently conducts routine inspections of facility operations to detect faulty equipment and systems. Equipment such as tanks, drums, and containment structures are checked routinely for signs of deterioration. Records of any preventive maintenance performed on equipment are maintained either in hard copy or electronically in the Environmental files.

The following preventive maintenance practices are employed at JW Aluminum to prevent stormwater pollution:

1. Equipment operators perform regular inspections on equipment.



- 2. Spill containment kits are maintained at various locations on the plant site and are shown on Figure 2.
- 3. Truck drivers stay with trucks at all times during loading and unloading operations.
- 4. Drums, totes, and storage tanks are periodically inspected for leaks.

3.4. Spill Prevention and Response

Spills and leaks together are the largest industrial source of stormwater pollution. Areas where spills can occur, and the anticipated drainage patterns of such spills are identified in this plan. Spill containment/clean-up materials are located around the facility to respond in the event of a release. Personnel should be familiar with the location and purpose of spill equipment so that any spills can be quickly contained and prevented from traveling outside of the immediate area of the spill. Complete spill kits to assist in the event of a release, are located at each area determined to have spill potential.

Response procedures are in place to address spill response measures. All employees have access to these plans and have been made aware of the proper procedures through the JW Aluminum Environmental Management System.

In the event of a spill or release of oil, hazardous material, waste and/or other potential pollutant that could affect stormwater quality, the following procedures shall be used:

- 1. The person discovering the spill or leak shall immediately notify the Group Leader, and most senior supervisor onsite via two-way radio, cell phone, or in person. JWA's Corporate Environmental Engineer shall be contacted immediately in the event of a major spill as defined by the spill response procedure.
- 2. If an oil, chemical, or hazardous waste spill occurs at any time other than the day shift, site personnel shall contact the Emergency Coordinator identified in the Spill Prevention Control and Countermeasure (SPCC) Plan.

The Emergency Coordinator, with the assistance of environmental personnel, shall immediately assess the nature, amount, and aerial extent of the release and shall identify the source. The Emergency Coordinator shall coordinate the mobilization of the necessary personnel and resources for the spill or leak cleanup. An area of isolation shall be established around the release to prevent exposure to personnel. Only personnel involved in the emergency operations shall be allowed within the designated and marked area. Further action will include:

- Ensuring that all required steps have been taken to clean up the spill event.
- Reporting the spill to the appropriate regulatory agencies.
- Reviewing and revising the measures and controls to prevent the recurrence of such an event.



Leaks and spills should be contained and cleaned up as soon as possible. If malfunctioning equipment is responsible for the spill or leak, repairs should also be conducted as soon as possible. Cleanup procedures include the use of dry absorbent materials or other cleanup methods. Spill kits are maintained at appropriate locations at the facility. Used absorbent material should be disposed of properly.

In addition, in accordance Part 3.1.4 of the IGP, JW Aluminum's spill response procedures will, at a minimum, ensure the following:

- 1. Procedures for plainly labeling containers that could be susceptible to spillage or leakage. This will encourage proper handling and facilitate rapid response if spills or leaks occur.
- 2. Preventive measures such as barriers between material storage and traffic areas, secondary containment provisions, and procedures for material storage and handling.
- 3. Procedures for expeditiously stopping, containing, and cleaning up leaks, spills, and other releases. Employees who may cause, detect, or respond to a spill or leak must be trained in these procedures and have necessary spill response equipment available.
- 4. Procedures for notification of appropriate emergency response agencies and regulatory agencies. Where a leak, spill, or other release containing a hazardous substance or oil in an amount equal to or in excess of a reportable quantity established under either 40 CFR Part 110, 40 CFR Part 117, or 40 CFR Part 302, occurs during a 24-hour period, you must notify the following as soon as you have knowledge of the discharge:
 - National Response Center (NRC) at 800-424-8802 in accordance with the requirements of 40 CFR Part 110, 40 CFR Part 117, and 40 CFR Part 302 and
 - \circ Arkansas Division of Emergency Management at 800-322-4012
 - $\circ~$ ADEQ's Emergency Management Services at 501-682-0716

State or local requirements may necessitate reporting spills or discharges to local emergency response, public health, or drinking water supply agencies. Contact information must be in locations that are readily accessible and available.

3.5. Erosion and Sediment Controls

JW Aluminum uses a variety of stabilization measures to control erosion of sediments from topographical features. The slope of the site topography varies from flat to gently sloping. Areas on the site are most commonly stabilized with permanent grass seeding around industrial process, buildings, and office areas to prevent erosion. Remote areas are stabilized with natural growth of underbrush and grasses.



Site access roads are permanently stabilized with concrete, crushed stone, or asphalt paving to prevent erosion of sediment from plant vehicles and heavy equipment. These structural control measures reduce vehicle tracking of sediments and generation of dust.

JW Aluminum provides measures and controls to manage stormwater runoff that are reasonable and appropriate for facility operations. Implementation and routine inspections and maintenance of these controls are effective means in preventing potential pollutant sources from entering drainage systems. Appropriate measures and controls provide the sequential systems necessary for the prevention of stormwater pollution and lessen any impact of runoff from the site. These measures include:

- Vegetated swales;
- Vegetated open areas;
- Perimeter drainage ditches;
- Preservation of natural vegetation;
- Buffer zones next to drainage areas and along ditch banks;
- Ditch bank stabilization; and
- Flow stabilization around areas of possible erosion.

JW Aluminum will use appropriate stabilization measures to control erosion and manage runoff should any areas of concern develop in the future. EPA provides sector-specific guidance for stabilization measures and runoff management BMPs in the *Industrial Stormwater Fact Sheet for Primary Metals* at

https://www.epa.gov/sites/default/files/2015-0/documents/sector_f_primarymetals.pdf.

3.6. Management of Runoff

Stormwater falling on the JW Aluminum site infiltrates into the soil or runs overland or through vegetated ditches to one of 3 separate detention basins that are located on the property. Two detention basins located on the northern end of the property discharge on the west side of the property through outfall 1, and one detention basin located on the southwest corner of the facility discharges on the east side of the property thru outfall 2. The locations of these detention basins and associated outfalls are shown on the site map in the Figures tab of this Plan.

3.7. Salt Storage Piles and Pavement De-icing

As discussed in Section 2.4 of this SWPPP, JW Aluminum does not maintain storage piles containing salt used for deicing or other commercial or industrial purposes and areas where deicing is expected to occur. Furthermore, the JW Aluminum facility does not conduct any pavement deicing.

3.8. Employee Training

Employees involved in implementing this SWPPP shall be trained in the procedures and goals of the SWPPP <u>at least once per year</u>. Training records are kept by the Corp



Stormwater Pollution Prevention Plan JW Aluminum, Inc. - Russellville

Environmental Engineer as part of the Environmental Management System using the form in Appendix D. The purpose of training is to familiarize employees with the goals and procedures outlined in the plan. Employees will be trained on housekeeping, inspection, preventative maintenance, and spill response procedures in the plan. Employees will be encouraged to identify practices which could contribute pollutants to stormwater discharged from the site and offer solutions or alternatives to improve the situation. Training topics shall address:

- The general goals of the plan
- Record keeping
- Preventative maintenance
- Good housekeeping procedures
- Visual inspections
- Safety measures
- Spill prevention, control and response
- Fueling procedures
- Painting & blasting procedures
- Proper handling (collection, storage, and disposal) of used oil, spent solvents, spent abrasives, vessel wastewaters, and scrap lead-acid batteries.
- Any other topics pertaining to stormwater management

Training shall address how and why each component of the plan must be implemented. Employees trained will include all members of the Pollution Prevention Team.

The SWPPP Coordinator is responsible for developing and implementing the SWPPP training program and determining the appropriate level of training required for each employee position at the facility. The SWPPP Coordinator is also responsible for maintaining up-to-date records of all employees trained.

3.9. Non-Stormwater Discharges

Stormwater outfalls have been evaluated by JW Aluminum for the presence of unpermitted non-stormwater discharges. A Non-Stormwater Discharge Assessment Form is included as Appendix E.

Non-stormwater discharges are further discussed in Section 2.3 of this plan.

3.10. Waste, Garbage and Floatable Debris

JW Aluminum will ensure that waste, garbage, and floatable debris are not discharged to receiving waters by keeping exposed areas free of such materials or by intercepting them before they are discharged.

3.11. Dust Generation and Vehicle Tracking of Industrial Materials

Most of the industrial activities and associated materials used at the JW Aluminum facility are all performed on paved areas of the site. In addition, JW Aluminum maintains good



housekeeping practices that help minimize generation of dust and off-site tracking of raw, final, or waste materials.



4. Schedules and Procedures for Monitoring

4.1. Parameter Benchmark Monitoring

All facilities are required to conduct monitoring and sampling of stormwater at each outfall as specified below. The benchmark concentrations are not effluent limitations; a benchmark exceedance, therefore, is not a permit violation. Benchmark Monitoring data are primarily to be used by the facility staff to determine the overall effectiveness of BMPs and control measures in controlling the discharge of pollutants to the environment and to assist the facility in knowing when additional corrective action(s) may be necessary.

The parameter benchmark monitoring required for the JW Aluminum Russellville facility under Subsector F3 are:

Benchmark Parameter	Maximum Concentration	Frequency	Sample Type
ph	Min: 6.0 Max: 9.0	Once/year	grab
Total Suspended Solids (TSS)	100 mg/L	Once/year	grab
Total Copper	0.0756 mg/L	Once/year	grab
Total Zinc	0.684 mg/L	Once/year	grab

4.2. Effluent Limitations Guidelines Monitoring

There are no applicable procedures for JW Aluminum since there are no effluent limitations guidelines monitoring requirements for industrial activities in Sector F of the IGP.

4.3. Impaired Waters Monitoring

There are no impaired waters monitoring requirements for the JW Aluminum site at this time. ADEQ shall notify JW if impaired waterways monitoring is required in the future.

4.4. Required ADEQ Monitoring

JW Aluminum will comply with any additional discharge monitoring requirements upon notification from ADEQ.



5. Inspections

Stormwater inspections are to be performed starting on the effective date of the General Permit, which was July 1, 2019. The table below lists the inspections required to comply with the General Permit:

Inspection Name	Frequency
Visual Site Inspection	Quarterly, with once per year during a rainfall
Comprehensive Site Compliance Evaluation	Annually

5.1. Visual Site Inspections

Qualified facility personnel shall conduct routine facility inspections of all areas of the facility where industrial materials or activities are exposed to stormwater, all stormwater control measures used to comply with this permit, and stormwater outfalls for the presence of floating materials, visible sheen, discoloration, turbidity, odor, etc. These visual inspections will be conducted on a quarterly basis.

At least one of the four visual inspections will be conducted during a period when stormwater discharge is occurring.

One inspection shall check for the presence of non-stormwater discharges, such as domestic wastewater, non-contact cooling water, or process wastewater (including leachate), to the stormwater drainage system that are not authorized under this general permit. This shall be done preferably during dry weather when it is easier to find non-stormwater discharges. If a non-stormwater discharge is discovered, JW will notify ADEQ and eliminate the illicit discharge within 30 days.

The results of the quarterly visual site inspections will be recorded on the form included in Appendix F of this SWPPP.

5.2. Comprehensive Site Compliance Evaluations

Qualified personnel will complete a Comprehensive Site Compliance Evaluation of the facility on an annual basis. This Evaluation will include the following:

- Areas contributing to a stormwater discharge associated with industrial activity will be visually inspected for evidence of, or the potential for, pollutant entering the drainage system.
- Measures to reduce pollutant loadings will be evaluated to determine whether they are adequate and properly implemented in accordance with the terms of the permit and SWPPP, or whether additional control measures are needed.
- Structural stormwater management measures, sediment and control measures, and other structural pollution prevention measures identified in the plan will be



Stormwater Pollution Prevention Plan JW Aluminum, Inc. - Russellville

observed to ensure they are properly maintained and operated correctly.

• A visual inspection of equipment needed to implement spill response will be conducted.

Based on the results of the inspection, the following will be completed:

- The description of potential pollutant sources identified in the SWPPP will be revised as appropriate within 30 days of the inspection.
- Implementation of any changes to the SWPPP shall be performed in a timely manner, but in no case more than 90 days from the date of the inspection.
- A report summarizing the evaluation will be completed and maintained with the SWPPP.

The results of the Comprehensive Site Compliance Evaluation will be recorded on the form included in Appendix G of this SWPPP.



Stormwater Pollution Prevention Plan JW Aluminum, Inc. - Russellville April 2023

6. SWPPP Certification

I certify under penalty of law that this document and all appendices were prepared under my direction or supervision in accordance with a system designed to assure that qualified personnel properly gathered and evaluated the information submitted. Based on my inquiry of the person or persons who manage the system, or those persons directly responsible for gathering the information, the information submitted is, to the best of my knowledge and belief, true, accurate, and complete. I am aware that there are significant penalties for submitting false information, including the possibility of fine and imprisonment for knowing violations.

Name:	Kole Gray	Title:	Plant Manager
Signature:	Koh Gros		Date: <u>4-5-2023</u>

7. SWPPP Modifications

This SWPPP will be modified whenever necessary to address any of the following triggering conditions that occur or are detected during an inspection, monitoring, or other means:

- An unauthorized release or discharge (e.g., spill, leak, or discharge of nonstorm water not authorized by this or another NPDES permit) occurs;
- A discharge violates a numeric effluent limit;
- Proposed control measures are not stringent enough for the discharge to meet applicable water quality standards;
- A required control measure was never installed, was installed incorrectly, or is not being properly operated or maintained
- Visual assessments indicate obvious signs of stormwater pollution (e.g., color, odor, floating solids, settled solids, suspended solids, foam)

If construction or a change in design, operation, or maintenance at JW Aluminum significantly changes the nature of pollutants discharged in stormwater or significantly increases the quantity of pollutants discharged, JW Aluminum will review the selection, design, installation, and implementation of control measures to determine if modifications are necessary to meet the effluent limits in the General Permit.

Changes to the SWPPP will be signed and dated by the signatory authority on the form provided on the following page.



RECORD OF MODIFICATIONS

Stormwater Pollution Prevention Plan

Revision Number	Description of Modification	Management Certification	Revision Date
	Original Issue	David Riley	January 2006
1	Update contact information, change from Norpar to Linpar	Will Ryan	April 2010
2	Update date on new permit and removed Outfall 002 from document	Will Ryan	January 2011
3	Full update to SWPPP to comply with new IGP issued by ADEQ July 2014	Mike Whitten	December 2017
4	Full update to SWPPP to comply with new IGP issued by ADEQ July 2019	Mike Whitten	April 2019
5	Personnel changes	Kole Gray	April 2023



Figures





JW Aluminum, Inc. Russellville, AR

Figure 2. Site Map



Appendices



Appendix A

NPDES General Permit for Storm Water Discharges Associated with Industrial Activities



AUTHORIZATION TO DISCHARGE STORMWATER UNDER THE NATIONAL POLLUTANT DISCHARGE ELIMINATION SYSTEM AND THE ARKANSAS WATER AND AIR POLLUTION CONTROL ACT

In accordance with the provisions of the Arkansas Water and Air Pollution Control Act (Ark. Code Ann. § 8-4-101 et seq.), and the Clean Water Act (33 § U.S.C. 1251 et seq.),

Facilities Discharging Stormwater Associated With Industrial Activity

are authorized to discharge to all receiving waters except as stated in Part 1.8 (Limitations on Coverage) in accordance with eligibility requirements, Notice of Intent (NOI) requirements, Stormwater Pollution Prevention Plan (SWPPP) requirements, effluent limitations, monitoring requirements, and other conditions set forth in this permit.

For facilities that are eligible for coverage under this Stormwater Industrial General Permit (IGP), the Department sends a Notice of Coverage (NOC) with tracking permit number starting with ARR00 to the facility. The NOC includes the Department's determination that a facility is covered under this permit, and may specify alternate requirements outlined in the permit.

Effective Date:

07/01/2019

Expiration Date:

06/30/2024

Caleb J. Osborne Associate Director Office of Water Quality Arkansas Department of Environmental Quality

1.6.18 Issuance Date

TABLE OF CONTENTS

PART 1: PERMIT REQUIREMENTS	1
PART 2: AUTHORIZATION UNDER THIS PERMIT	10
PART 3: BEST MANAGEMENT PRACTICES, LIMITATIONS AND MONITORING REQUIREMENTS	13
PART 4: STORMWATER POLLUTION PREVENTION PLAN (SWPPP)	24
PART 5: EVALUATIONS AND RECORDKEEPING REQUIREMENTS	31
PART 6: TOXICITY TESTING	33
PART 7: STANDARD PERMIT CONDITIONS	36
PART 8: DEFINITIONS	41

ABBREVIATIONS

APC&EC - Arkansas Pollution Control and Ecology Commission
BAT - best available technology economically achievable
BCT - best conventional pollutant control technology
BMP - best management practice
BOD ₅ - five-day biochemical oxygen demand
BPT - best practicable control technology currently available
CFR - Code of Federal Regulations
COD - chemical oxygen demand
CPP - continuing planning process
CWA - Clean Water Act
DO - dissolved oxygen
ELG - effluent limitation guidelines
EPA - United States Environmental Protection Agency
ESA - Endangered Species Act
FCB - fecal coliform bacteria
IGP - Stormwater Industrial General Permit ARR000000
MQL - minimum quantification level
NAICS - North American Industry Classification System
NPDES - National Pollutant Discharge Elimination System
O&G - oil and grease
Reg. 2 - APC&EC Regulation No. 2
Reg. 6 - APC&EC Regulation No. 6
Reg. 8 - APC&EC Regulation No. 8
Reg. 9 - APC&EC Regulation No. 9
SIC - standard industrial classification
SWPPP – stormwater pollution prevention plan
TMDL - total maximum daily load
TP - total phosphorus
TSS - total suspended solids
USF&WS - United States Fish and Wildlife Service
USGS - United States Geological Survey
WET - whole effluent toxicity
WQS - water quality standards

PART 1: PERMIT REQUIREMENTS

- **1.1** <u>Coverage Under This Permit.</u> This Stormwater Industrial General Permit (IGP) authorizes discharges from facilities composed of stormwater associated with industrial activity, as defined in Part 8.33, where those discharges enter waters of the State, or a Municipal Separate Storm Sewer System (MS4) leading to waters of the State. The purpose of this permit is to minimize the discharge of stormwater pollutants from industrial activity. The operator shall read and understand the conditions of the permit.
- **1.2** <u>Availability of Permit, Forms, and Information.</u> A copy of this general permit, forms, reference materials, and other information is available on the Stormwater webpage of the ADEQ web site:

https://www.adeq.state.ar.us/water/permits/npdes/stormwater/ .

Hard copies may also be obtained by contacting the General Permits Section of the Office of Water Quality at (501) 682-0623 or by writing to:

General Permits Section Office of Water Quality Arkansas Department of Environmental Quality 5301 Northshore Drive North Little Rock, AR 72118

- **1.3** <u>**Permit Area**</u>. This permit includes all areas within the State of Arkansas.
- **1.4** <u>Eligibility</u>. The following stormwater discharges are eligible for coverage under this permit, unless otherwise made ineligible under Part 1.8:
 - **1.4.1** All new and existing discharges composed entirely of stormwater associated with industrial activity from the facility's primary industrial activity, as defined in Part 8.33, and provided the primary industrial activity is included in Part 1.5.
 - **1.4.2** Discharges designated by the Department as needing a stormwater permit. The Department may notify a facility that a stormwater permit is needed. Any such notice will briefly state the reason for such a decision.
 - **1.4.3** Discharges subject to any of the national stormwater-specific effluent limitations guidelines listed below.

Regulated Discharge	40 CFR Section	
Runoff from material storage piles at cement manufacturing facilities	Part 411 Subpart C	
Runoff from phosphate fertilizer manufacturing facilities that comes into contact with any raw materials, finished product, byproducts or waste products (SIC 2874)	Part 418, Subpart A	
Runoff from coal storage piles at steam electric generating facilities	Part 423	
Runoff from asphalt emulsion facilities	Part 443 Subpart A	
Runoff from airport deicing at primary airports	Part 449 Subpart A	
Mine dewatering	Part 436 Subparts B and C	

1.5 <u>Categories of Facilities Covered by this Permit</u>: This permit is available for stormwater discharges from the following sectors of industrial activities, as well as any discharge not covered under the general sectors that has been identified by the Department as appropriate for coverage. The sector descriptions below are based on Standard Industrial Classification (SIC) Codes and Industrial Activity Codes consistent with the definition of stormwater discharge associated with industrial activity at 40 CFR 122.26(b)(14)(i-ix, xi). Some Industrial Sectors have additional eligibility requirements that must be met before permit coverage is required. Please refer to 40 CFR 122.26(b)(14)(i-ix, xi) for full sector activity descriptions. The sectors are listed in the following table:</u>

	Sectors of Industrial Activity Covered by This Permit		
Sector and Sub-sector	SIC Code or Activity Code	Activity Represented	
SECTOR A:	FIMBER PRODUCTS		
A1	2421	General Sawmills and Planing Mills	
A2	2491	Wood Preserving	
A3	2411	Log Storage and Handling	
	2426	Hardwood Dimension and Flooring Mills	
	2429	Special Product Sawmills, Not Elsewhere Classified	
	2431-2439 (except 2434)	Millwork, Veneer, Plywood, and Structural Wood (see Sector W)	
A4	2448	Wood Pallets and Skids	
	2449	Wood Containers, Not Elsewhere Classified	
	2451, 2452	Wood Buildings and Mobile Homes	
	2493	Reconstituted Wood Products	
	2499	Wood Products, Not Elsewhere Classified	
A5	2441	Nailed and Lock Corner Wood Boxes and Shook	
SECTOR B: I	PAPER AND ALLIED	PRODUCTS	
B1	2631	Paperboard Mills	
	2611	Pulp Mills	
	2621	Paper Mills	
B2	2652-2657	Paperboard Containers and Boxes	
	2671-2679	Converted Paper and Paperboard Products, Except Containers and Boxes	
SECTOR C:	CHEMICALS AND AL	LIED PRODUCTS	
C1	2873-2879	Agricultural Chemicals	
C2	2812-2819	Industrial Inorganic Chemicals	
C3	2841-2844	Soaps, Detergents, and Cleaning Preparations; Perfumes, Cosmetics, and Other Toilet Preparations	
C4	2821-2824	Plastics Materials and Synthetic Resins, Synthetic Rubber, Cellulosic and Other Manmade Fibers Except Glass	
	2833-2836	Medicinal Chemicals and Botanical Products; Pharmaceutical Preparations; in vitro and in vivo Diagnostic Substances; and Biological Products, Except Diagnostic Substances	
	2851	Paints, Varnishes, Lacquers, Enamels, and Allied Products	
	2861-2869	Industrial Organic Chemicals	
C5	2891-2899	Miscellaneous Chemical Products	
	3952	Inks and Paints, Including China Painting Enamels, India Ink, Drawing	
	(limited to list of inks	Ink, Platinum Paints for Burnt Wood or Leather Work, Paints for China	
	and paints)	Painting, Artist's Paints and Artist's Watercolors	
	2911	Petroleum Refining	
		ND ROOFING MATERIALS AND LUBRICANTS	
D1	2951, 2952	Asphalt Paving and Roofing Materials	
D2	2992, 2999	Miscellaneous Products of Petroleum and Coal	

	Sectors of	f Industrial Activity Covered by This Permit
Sector and Sub-sector	SIC Code or Activity Code	Activity Represented
SECTOR E:	GLASS, CLAY, CEME	NT, CONCRETE, AND GYPSUM PRODUCTS
E1	3251-3259	Structural Clay Products
	3261-3269	Pottery and Related Products
E2	3271-3275	Concrete, Gypsum, and Plaster Products
	3211	Flat Glass
	3221, 3229	Glass and Glassware, Pressed or Blown
E3	3231	Glass Products Made of Purchased Glass
13	3241	Hydraulic Cement
	3281	Cut Stone and Stone Products
	3291-3299	Abrasive, Asbestos, and Miscellaneous Nonmetallic Mineral Products
SECTOR F: 1	PRIMARY METALS	
F1	3312-3317	Steel Works, Blast Furnaces, and Rolling and Finishing Mills
F2	3321-3325	Iron and Steel Foundries
F3	3351-3357	Rolling, Drawing, and Extruding of Nonferrous Metals
F4	3363-3369	Nonferrous Foundries (Castings)
	3331-3339	Primary Smelting and Refining of Nonferrous Metals
F5	3341	Secondary Smelting and Refining of Nonferrous Metals
	3398, 3399	Miscellaneous Primary Metal Products
SECTOR G:	METAL MINING (OR	E MINING AND DRESSING)
G1	1021	Copper Ore and Mining Dressing Facilities
	1011	Iron Ores
	1021	Copper Ores
	1031	Lead and Zinc Ores
G2	1041, 1044	Gold and Silver Ores
	1061	Ferroalloy Ores, Except Vanadium
	1081	Metal Mining Services
	1094, 1099	Miscellaneous Metal Ores
SECTOR H:	COAL MINES AND CO	OAL MINING-RELATED FACILITIES
H1	1221-1241	Coal Mines and Coal Mining-Related Facilities
SECTOR I: C	OIL AND GAS EXTRA	CTION AND REFINING
	1311	Crude Petroleum and Natural Gas
I1	1321	Natural Gas Liquids
	1381-1389	Oil and Gas Field Services
SECTOR J: N	MINERAL MINING AN	ND DRESSING
J1	1442	Construction Sand and Gravel
JI	1446	Industrial Sand
	1411	Dimension Stone
J2	1422-1429	Crushed and Broken Stone, Including Rip Rap
	1481	Nonmetallic Minerals Services, Except Fuels
	1499	Miscellaneous Nonmetallic Minerals, Except Fuels

	Sectors of Industrial Activity Covered by This Permit		
Sector and Sub-sector	SIC Code or Activity Code	Activity Represented	
12	1455, 1459	Clay, Ceramic, and Refractory Materials	
J3	1474-1479	Chemical and Fertilizer Mineral Mining	
SECTOR K:	HAZARDOUS WASTE	TREATMENT, STORAGE, OR DISPOSAL FACILITIES	
K1	HZ	Hazardous Waste Treatment, Storage, or Disposal Facilities, including those that are operating under interim status or a permit under subtitle C of RCRA	
SECTOR L:	LANDFILLS, LAND AI	PPLICATION SITES, AND OPEN DUMPS	
L1	LF	Municipal Solid Waste Landfill (MSWLF) Areas Closed in Accordance with 40 CFR 258.60	
L2	LF	All Landfill, Land Application Sites and Open Dumps, except Municipal Solid Waste Landfill (MSWLF) Areas Closed in Accordance with 40 CFR 258.60	
SECTOR M:	AUTOMOBILE SALV	AGE YARDS	
M1	5015	Automobile Salvage Yards	
SECTOR N:	SCRAP RECYCLING I		
N1	5093	Scrap Recycling and Waste Recycling Facilities except Source- Separated Recycling	
N2	5093	Source-separated Recycling Facility	
SECTOR O:	STEAM ELECTRIC G	ENERATING FACILITIES	
O1	SE	Steam Electric Generating Facilities, including coal handling sites	
SECTOR P: I	LAND TRANSPORTAT	TION AND WAREHOUSING	
	4011, 4013	Railroad Transportation	
	4111-4173	Local and Highway Passenger Transportation	
P1	4212-4231	Motor Freight Transportation and Warehousing	
	4311	United States Postal Service	
	5171	Petroleum Bulk Stations and Terminals	
SECTOR Q:	WATER TRANSPORT	ATION	
Q1	4412-4499	Water Transportation Facilities	
SECTOR R: S	SHIP AND BOAT BUII	LDING AND REPAIRING YARDS	
R1	3731, 3732	Ship and Boat Building or Repairing Yards	
SECTOR S: A	AIR TRANSPORTATIO	ON FACILITIES	
S1	4512-4581	Air Transportation Facilities	
SECTOR T: 7	FREATMENT WORKS		
T1	TW	Treatment Works treating domestic sewage or any other sewage sludge or wastewater treatment device or system, used in the storage, treatment, recycling, and reclamation of municipal or domestic sewage, including land dedicated to the disposal of sewage sludge that are located within the confines of the facility, with a design flow of 1.0 MGD or more, or required to have an approved pretreatment program under 40 CFR Part 403. Not included are farm lands, domestic gardens or lands used for sludge management where sludge is beneficially reused and which are not physically located in the confines of the facility, or areas that are in compliance with section 405 of the CWA.	

	Sectors of Industrial Activity Covered by This Permit		
Sector and Sub-sector	SIC Code or Activity Code	Activity Represented	
SECTOR U:	FOOD AND KINDRED	PRODUCTS	
U1	2041-2048	Grain Mill Products	
U2	2074-2079	Fats and Oils Products	
	2011-2015	Meat Products	
	2021-2026	Dairy Products	
	2032-2038	Canned, Frozen, and Preserved Fruits, Vegetables, and Food Specialties	
U3	2051-2053	Bakery Products	
03	2061-2068	Sugar and Confectionery Products	
	2082-2087	Beverages	
	2091-2099	Miscellaneous Food Preparations and Kindred Products	
	2111-2141	Tobacco Products	
		AREL, AND OTHER FABRIC PRODUCT MANUFACTURING;	
LEATHER A	ND LEATHER PRODU		
	2211-2299	Textile Mill Products	
V1	2311-2399	Apparel and Other Finished Products Made from Fabrics and Similar Materials	
	3131-3199	Leather and Leather Products (note: see Sector Z1 for Leather Tanning and Finishing)	
SECTOR W:	FURNITURE AND FIX	KTURES	
W7.1	2434	Wood Kitchen Cabinets	
W1	2511-2599	Furniture and Fixtures	
SECTOR X:	PRINTING AND PUBL	ISHING	
X1	2711-2796	Printing, Publishing, and Allied Industries	
	RUBBER, MISCELLAN URING INDUSTRIES	NEOUS PLASTIC PRODUCTS, AND MISCELLANEOUS	
	3011	Tires and Inner Tubes	
	3021	Rubber and Plastics Footwear	
Y1	3052, 3053	Gaskets, Packing and Sealing Devices, and Rubber and Plastic Hoses and Belting	
	3061, 3069	Fabricated Rubber Products, Not Elsewhere Classified	
	3081-3089	Miscellaneous Plastics Products	
	3931	Musical Instruments	
	3942-3949	Dolls, Toys, Games, and Sporting and Athletic Goods	
	3951-3955		
Y2	(except 3952 –	Pens, Pencils, and Other Artists' Materials	
	see Sector C)		
	3961, 3965	Costume Jewelry, Costume Novelties, Buttons, and Miscellaneous Notions, Except Precious Metal	
	3991-3999	Miscellaneous Manufacturing Industries	
SECTOR Z: 1	LEATHER TANNING	AND FINISHING	
Z1	3111	Leather Tanning and Finishing	

Sectors of Industrial Activity Covered by This Permit		
Sector and Sub-sector	SIC Code or Activity Code	Activity Represented
SECTOR AA	: FABRICATED META	AL PRODUCTS
AA1	3411-3499 (except 3479) 3911-3915	Fabricated Metal Products, Except Machinery and Transportation Equipment, and Coating, Engraving, and Allied Services. Jewelry, Silverware, and Plated Ware
AA2	3479	Fabricated Metal Coating and Engraving
SECTOR AB: TRANSPORTATION EQUIPMENT, INDUSTRIAL OR COMMERCIAL MACHINERY		
AB1	3511-3599 (except 3571-3579) 3711-3799 (except 3731, 3732)	Industrial and Commercial Machinery, Except Computer and Office Equipment (see Sector AC) Transportation Equipment Except Ship and Boat Building and Repairing (see Sector R)
SECTOR AC		CTRICAL, PHOTOGRAPHIC, AND OPTICAL GOODS
	3571-3579	Computer and Office Equipment
AC1	3812-3873	Measuring, Analyzing, and Controlling Instruments; Photographic and Optical Goods, Watches, and Clocks
	3612-3699	Electronic and Electrical Equipment and Components, Except Computer Equipment
SECTOR AD: NON-CLASSIFIED FACILITIES		
AD1	Other stormwater discharges designated by the Director as needing a permit (see 40 CFR $122.26(a)(9)(i)(C) \& (D)$) or any facility discharging stormwater associated with industrial activity not described by any of Sectors A-AC. NOTE: Facilities may not elect to be covered under Sector AD. Only the Director may assign a facility to Sector AD.	

1.6 <u>Allowable Non-stormwater Discharges.</u> The following non-stormwater discharges are authorized by this permit:

- **1.6.1** discharges from emergency firefighting activities;
- **1.6.2** fire hydrant flushings;
- **1.6.3** potable water sources including waterline flushings;
- **1.6.4** runoff from irrigation using non-process water;
- **1.6.5** landscape watering provided all pesticides, herbicides, and fertilizers have been applied in accordance with the approved labeling;
- **1.6.6** uncontaminated routine external building washdown which does not use detergents;
- **1.6.7** uncontaminated pavement wash waters where spills or leaks of toxic or hazardous materials have not occurred (unless all spilled material has been removed) and where detergents are not used;
- **1.6.8** air compressor condensate;
- **1.6.9** steam condensate;
- **1.6.10** uncontaminated condensate from air conditioners, coolers, and other compressors and from the outside storage of refrigerated gases or liquids (such as the discharge of thawed condensate from the surface of liquid nitrogen tanks stored outdoors);
- **1.6.11** incidental windblown mist from cooling towers that collects on rooftops or adjacent portions of the facility, but not intentional discharges from the cooling tower (e.g., "piped" cooling tower blowdown or drains);
- **1.6.12** uncontaminated ground water or spring water (See Note Below);
- **1.6.13** foundation or footing drains where flows are not contaminated with process materials such as solvents, or other toxic or hazardous material (see Note below);
- 1.6.14 excavation dewatering (see Note below and the definition in Part 8.11); and
- **1.6.15** non-process water used for dust suppression on uncontaminated roads.

NOTE: There shall be no turbid discharges to surface waters of the state resulting from dewatering activities. If trench or ground waters contain sediment, it must pass through a sediment settling pond or other equally effective sediment control device, prior to being discharged. Alternatively, sediment may be removed by settling in place or by dewatering into a sump pit, filter bag, or comparable practice. Ground water dewatering which does not contain sediment or other pollutants is not required to be treated prior to discharge. However, care must be taken when discharging ground water to ensure that it does not become pollutant-laden by traversing over disturbed soils or other pollutant sources.

- 1.7 <u>Conditional No Exposure Exclusion</u>. In accordance with 40 CFR 122.26(g), a No Exposure Exclusion is a conditional exclusion applicable to all categories of industrial activity (except construction activity) with no exposure of industrial materials and activities to stormwater. All facilities with point source discharges composed entirely of stormwater associated with industrial activity that satisfy criteria of no exposure and complete the No Exposure Exclusion Certification Form will be able to obtain exclusion from this general permit. The Exclusion is available on a facility-wide basis only, not for individual outfalls. If any industrial activities or materials are or will be exposed to precipitation, the facility is not eligible for the No Exposure Exclusion. To apply for a No Exposure Exclusion, a complete and accurate No Exposure Exclusion Certification Form and an initial permit fee as required under the provisions of Reg. 9 should be submitted. Subsequent annual fees will be billed by the Department. Facilities operating under a 2014 Industrial Stormwater General Permit No Exposure Exclusion must submit a Recertification NOI under Part 2.2, assuming the facility still qualifies for the exclusion.
- **1.8** <u>Limitations on Coverage (Exclusions)</u>. The following stormwater discharges associated with industrial activity are not covered by this permit:
 - **1.8.1** <u>Discharges Mixed with Non-Stormwater</u>. Stormwater discharges associated with industrial activity that are mixed with sources of non-stormwater, except for non-stormwater discharges that are identified by and in compliance with Part 1.6 of the permit.

- **1.8.2** <u>Stormwater Discharges Associated with Construction Activity</u>. Stormwater discharges associated with construction activity disturbing one acre or more are not eligible for coverage under this permit, even if a permittee currently has coverage under this permit.
- **1.8.3** <u>Discharges Currently Covered by Another Permit.</u> A facility is not eligible for coverage under this permit unless stormwater requirements from the individual permit can be transferred to this general permit. In order to avoid conflict with the "anti-backsliding" provisions of the Clean Water Act (CWA), a permit transfer will only be allowed where the outfall in the individual permit did not contain numeric water quality-based limitations with an exception of pH. A pH range limit would not necessarily be considered a water-quality based limit unless developed to address known discharge problems at a particular facility. Compliance with the numeric limitations under the individual permit could also be criteria for eligibility to transfer from an individual permit to the general permit.</u>
- **1.8.4** <u>Discharges Subject to Effluent Guidelines</u>. Stormwater discharges associated with industrial activity from facilities which are subject to existing effluent guideline limitations addressing stormwater with the exception of those listed in Part 1.4.3.
- **1.8.5** <u>Discharges into Impaired Receiving Waters (303(d) List)</u>. Discharges from a facility into receiving waters listed as impaired under Section 303(d) of the Clean Water Act are not eligible for coverage under this permit, unless the permittee:
 - 1.8.5.1 documents that the pollutant(s) for which the waterbody is impaired is not present in the facility's stormwater discharge(s) and retain documentation of the finding with the SWPPP; or
 - 1.8.5.2 incorporate into the SWPPP any additional BMPs needed:
 - 1.8.5.2.1 to prevent to the maximum extent practicable exposure of pollutants to stormwater for which the waterbody is impaired; and
 - 1.8.5.2.2 to sufficiently protect water quality.

Please note that the Department will review this information. If it is determined that the facility will discharge to an impaired water body, then the Department may include additional requirements.

- **1.8.6** <u>Discharges into Receiving Waters with an Approved TMDL.</u> Discharges from a facility into receiving waters for which there is an established Total Maximum Daily Load (TMDL) allocation are not eligible for coverage under this permit unless:
 - 1.8.6.1 the permittee develops and certifies a SWPPP that is consistent with the assumptions and requirements in the approved TMDL; and
 - 1.8.6.2 if a specific numeric wasteload allocation has been established that would apply to the facility's discharges, the operator must incorporate that allocation into its SWPPP and implement necessary steps to meet that allocation.

Please note that the Department will be reviewing this information. If it is determined that the facility will discharge to receiving waters with an approved TMDL, then the Department may require additional BMPs.

- **1.8.7** Direct Discharges into an Extraordinary Resource Water (ERW), Natural and Scenic Waterway (NSW), or Ecologically Sensitive Waterbody (ESW). Discharges from a facility directly into receiving waters which are listed as an ERW, NSW, or ESW under the authority of Reg. 2 are not eligible for coverage under this permit unless:
 - 1.8.7.1 the permittee develops and certifies a SWPPP that includes additional BMPs needed to prevent to the maximum extent practicable exposure of pollutants to stormwater that could potentially impact water quality.

Please note that the Department will review this information. If it is determined that the facility will discharge to an ERW, NSW, or ESW, then the Department may require additional BMPs.

- **1.8.8** Discharges that the Department has determined will cause impairment or has reason to believe will compromise Water Quality Standards. Discharges from a facility into receiving waters which the Department has determined will cause an impairment, or has reason to believe will compromise Water Quality Standards, are not eligible for coverage under this permit unless:
 - 1.8.8.1 the permittee develops and certifies a SWPPP that includes additional BMPs needed to prevent to the maximum extent practicable exposure of pollutants to stormwater that could potentially impact water quality.

Please note that the Department will review this information. If it is determined that the facility will cause an impairment, or will compromise Water Quality Standards, then the Department may require additional requirements.

1.8.9 <u>Discharges containing polychlorinated biphenyls (PCBs)</u>. Discharges of stormwater known to contain PCBs are not eligible for coverage under this permit. Stormwater discharges containing PCBs must be covered under a separate NPDES permit, discharged to a sanitary sewer in accordance with applicable industrial pretreatment requirements, or disposed of otherwise in accordance with applicable law.

PART 2: AUTHORIZATION UNDER THIS PERMIT

- 2.1 <u>How to Obtain Authorization</u>. To obtain authorization under this permit, one must:
 - **2.1.1** Meet the Part 1.4 eligibility requirements.
 - **2.1.2** Develop a SWPPP according to the requirements in Part 4 of the permit and select, design, install, and implement control measures to meet effluent limitations, water quality standards, and parameter benchmark values.
 - **2.1.3** Submit a complete and accurate Application Package in accordance with Part 2.2, and an initial permit fee as required under the provisions of Reg. 9. Subsequent annual fees will be billed by the Department.

Timeframes for discharge authorization are contained in the table below. Unless notified by the Director to the contrary, Operators who submit such notifications are authorized to discharge stormwater associated with industrial activity under the terms and conditions of this permit after receipt of the Stormwater Industrial General Permit (IGP) Notice of Coverage (NOC).

2.2 <u>Notice of Intent (NOI) Deadlines</u>. Facilities that intend to obtain coverage for stormwater discharges from industrial activity under this general permit or have received authorization to discharge under a previously issued industrial general permit must submit an Application Package and perform additional actions in accordance with the following:

Category	Deadline for Submittal	Application Package	Other Required Actions
New dischargers	Minimum thirty (30) days prior to commencement of stormwater discharge from the facility.	 Completed NOI SWPPP ¹ Permit Fee 	NONE
Existing dischargers under 2014 IGP	The effective date of this permit.	1. Completed Recertification NOI	Update SWPPP, as necessary, to comply with the requirements of Part 4 by the effective date of this permit (Submittal of updated SWPPP is not required.)
New dischargers – No Exposure	Minimum thirty (30) days prior to commencement of stormwater discharge from the facility.	 Completed No Exposure Exclusion Certification Form Permit Fee 	NONE
Existing dischargers under 2014 IGP with No Exposure Exclusion	The effective date of this permit.	1. Completed Recertification NOI	NONE
Existing dischargers with No Exposure Exclusion who no longer qualify for Exclusion	Maximum thirty (30) days after knowledge of disqualification from No Exposure Exclusion.	 Completed NOI SWPPP¹ 	NONE

The Department understands that the SWPPP is a living document and the version submitted with an initial NOI may have portions that are not finalized. All required SWPPP sections must be included in the SWPPP submitted with the application package (even if they are not finalized), and the SWPPP must be certified as required under Part 7.8.

2.3 <u>Contents of the Notice of Intent</u>. The Notice of Intent includes, at a minimum, the following:

- 2.3.1 Permittee Name (Legal Applicant), Permittee, Address, Type, and Telephone Number
- 2.3.2 Invoice Contact Person, Mailing Information, and Telephone Number
- 2.3.3 Facility Name, Mailing Address, Location, Latitude, Longitude, SIC Codes, Description of Business/Process
- 2.3.4 Facility Contact Person and Phone Number
- **2.3.5** Outfall information specific to each and every outfall, including outfall name or number as indicated on site map(s) in the SWPPP, latitude, longitude, and receiving waterbody information.
- **2.3.6** Similar outfall information
- 2.3.7 Other information (i.e. Consulting Name, Address, and Telephone Number)
- **2.3.8** Certification and Signature of Permittee
- 2.3.9 Cognizant Official
- 2.4 <u>Where to Submit.</u> A complete package should be submitted to the Department at the following address:

General Permits Section Office of Water Quality Arkansas Department of Environmental Quality 5301 Northshore Drive North Little Rock, AR 72118

or via ePortal at the following web address: https://eportal.adeq.state.ar.us/

or by email to: <u>Water-permit-application@adeq.state.ar.us</u>. Complete documents (NOI, Recertification NOI, No Exposure Exclusion Certification Form, or SWPPP) must be submitted in Adobe Acrobat (.pdf) format.

Unless otherwise specified by the Department, the above mailing address should be used for all correspondence.

NOTE: A Notice of Coverage (NOC) will not be issued until payment has been received by the Department.

2.5 <u>Additional Notification</u>. Facilities which discharge stormwater associated with industrial activity to a small, medium, or large Municipal Separate Storm Sewer System (MS4), as defined in Parts 8.17 and 8.28 of this permit, must submit a copy of the Notice of Intent to the operator of the MS4 within the deadlines provided in Part 2.2 of this permit.

2.6 <u>Change of Facility Name, Ownership, or Authorization.</u>

Facilities that are authorized under this permit, which undergo a change in ownership, facility name, or signatory authorization (i.e., a new cognizant official, responsible person, etc.), must submit a Permit Transfer form to the Department. A Permit Transfer form can be obtained from the General Permits Section of the Office of Water Quality of the ADEQ website at: <u>www.adeq.state.ar.us</u>. For an ownership change, the permit transfer form must be submitted a minimum of 30 days prior to the date the transfer to the new operator will take place. The new owner must comply with the existing permit for the facility during the interim period.

2.7 <u>Terminating Coverage.</u>

2.7.1 <u>Submitting a Notice of Termination.</u> To terminate permit coverage, the permittee must submit a complete and accurate Notice of Termination (NOT). A Notice of Termination form may be obtained from the ADEQ website at: <u>www.adeq.state.ar.us</u>. The permittee is responsible for meeting the terms of this permit until the acceptance of the termination of authorization by the Department.

2.7.2 When to Submit a Notice of Termination.

The permittee must submit a Notice of Termination after:

- 2.7.2.1 The facility has ceased operations, stabilized exposed soils related to industrial activities that have the potential to cause a discharge of sediment, and there are not or no longer will be discharges of stormwater associated with industrial activity from the facility; or
- 2.7.2.2 The facility has obtained coverage under an individual or alternative general permit for all discharges required to be covered by an NPDES permit.

PART 3: BEST MANAGEMENT PRACTICES, LIMITATIONS AND MONITORING REQUIREMENTS

- **3.1.** <u>Best Management Practices</u>. <u>All facilities</u> must comply with the following BMPs. Parts 3.1.1 through 3.1.11 are considered part of every facility's SWPPP unless the permittee has incorporated into the SWPPP adequate justification or data indicating why the BMP does not apply to the facility or the facility's stormwater discharges. BMPs are primarily to be used by the facility as the factors to consider when attempting to prevent pollutants from leaving the facility via stormwater exposed to industrial activities.
 - **3.1.1.** <u>Minimize Exposure.</u> The operator must take actions as appropriate to minimize the exposure of potential sources of pollutants in the manufacturing, processing, and material storage areas (including loading and unloading, storage, disposal, cleaning, maintenance, and fueling operations) to rain, snow, snowmelt, and runoff by either locating these industrial materials and activities inside or protecting them with storm resistant coverings (although significant enlargement of impervious surface area is not recommended). In minimizing exposure, the operator should pay particular attention to the following:
 - use grading, berms, or curbing to prevent runoff of contaminated flows and divert run-on away from these areas;
 - locate materials, equipment, and activities so that leaks are contained in existing containment and diversion systems (confine the storage of leaky or leak-prone vehicles and equipment awaiting maintenance to protected areas);
 - clean up spills and leaks promptly using dry methods (e.g., absorbents) to prevent the discharge of pollutants;
 - use drip pans and absorbents under or around leaky vehicles and equipment or store indoors where feasible;
 - use spill/overflow protection equipment;
 - drain fluids from equipment and vehicles prior to on-site storage or disposal;
 - perform all cleaning operations indoors, under cover, or in bermed areas that prevent runoff and run-on and also that capture any overspray; and
 - ensure that all washwater drains to a proper collection system (i.e., not the stormwater drainage system).

The discharge of vehicle and equipment washwater, including tank cleaning operations, is not authorized by this permit. These wastewaters must be covered under a separate NPDES permit, discharged to a sanitary sewer in accordance with applicable industrial pretreatment requirements, or disposed of otherwise in accordance with applicable law.

Note: Industrial materials do not need to be enclosed or covered if stormwater runoff from affected areas will not be discharged to receiving waters or if discharges are authorized under another NPDES permit.

- **3.1.2.** <u>Good Housekeeping.</u> The operator must incorporate good housekeeping practices in an effort to keep clean all exposed areas that are potential sources of pollutants, using measures including, but not limited to, sweeping at regular intervals, keeping materials orderly and labeled, and storing materials in appropriate containers.
- **3.1.3.** <u>Maintenance.</u> The operator must regularly inspect, test, maintain, and repair all industrial equipment and systems to avoid situations that may result in leaks, spills, and other releases of pollutants in stormwater discharged to receiving waters. The operator must maintain all control measures that are used in the implementation of the Best Management Practices or to achieve the effluent limits required by this permit in effective operating condition. Nonstructural control measures must also be diligently maintained (e.g., spill response supplies available, personnel appropriately trained). If the operator finds that the control measures need to be replaced or repaired, the operator must make the necessary repairs or modifications as expeditiously as practicable.

- **3.1.4.** <u>Spill Prevention and Response Procedures.</u> The operator must minimize the potential for leaks, spills and other releases that may be exposed to stormwater and develop plans for effective response to such spills if or when they occur. At a minimum, the operator must implement:
 - Procedures for plainly labeling containers (e.g., "Used Oil," "Spent Solvents," "Fertilizers and Pesticides," etc.) that could be susceptible to spillage or leakage to encourage proper handling and facilitate rapid response if spills or leaks occur;
 - Preventative measures such as barriers between material storage and traffic areas, secondary containment provisions, and procedures for material storage and handling;
 - Procedures for expeditiously stopping, containing, and cleaning up leaks, spills, and other releases. Employees who may cause, detect, or respond to a spill or leak must be trained in these procedures and have necessary spill response equipment available. If possible, one of these individuals should be a member of the stormwater pollution prevention team (see Part 4.2.2); and
 - Procedures for notification of appropriate facility personnel, emergency response agencies, and regulatory agencies. Where a leak, spill, or other release containing a hazardous substance or oil in an amount equal to or in excess of a reportable quantity established under either 40 CFR Part 110, 40 CFR Part 117, or 40 CFR Part 302, occurs during a 24-hour period, the operator must notify the National Response Center (NRC) at (800) 424-8802 in accordance with the requirements of 40 CFR Part 110, 40 CFR Part 117, and 40 CFR Part 302 as soon as the operator has knowledge of the discharge. Local requirements may necessitate reporting spills or discharges to local emergency response, public health, or drinking water supply agencies. **Contact information must be in locations that are readily accessible and available.**
 - **3.1.5.Erosion and Sediment Controls.** The operator must stabilize exposed areas and control runoff using structural or non-structural control measures to minimize onsite erosion and sedimentation, and the resulting discharge of pollutants. Among other actions the operator must take to meet this limit, the operator must place flow velocity dissipation devices at discharge locations and within outfall channels where necessary to reduce erosion or settle out pollutants. In selecting, designing, installing, and implementing appropriate control measures, the operator is encouraged to consult with EPA's web-based resources relating to BMPs for erosion and sedimentation, including the sector-specific Industrial Stormwater Fact Sheet Series (https://www.epa.gov/npdes/industrial-stormwater-fact-sheet-series), National Menu of Best Management Practices (BMPs) for Stormwater (https://www.epa.gov/npdes/national-menu-best-management-practicesbmps-stormwater#edu). and Urban Runoff: National Management Measures (https://www.epa.gov/nps/urban-runoff-national-management-measures), and any similar publications.
- **3.1.6.** Management of Runoff. The operator must implement appropriate measures to manage the runoff from the property in such a manner as to minimize the pollutants in the discharge. These measures may include, but are not limited to, the diversion of the runoff away from areas where pollutants may be present or the reuse of stormwater runoff where practicable, by the use of measures that divert the runoff, contain the runoff, or allow for reuse of the runoff. In selecting, designing, installing, and implementing appropriate control measures, the operator is encouraged to consult with EPA's web-based resources relating to runoff sector-specific management, including the Industrial Stormwater Fact Sheet Series (https://www.epa.gov/npdes/industrial-stormwater-fact-sheet-series), National Menu of Best Management Practices (BMPs) for Stormwater (https://www.epa.gov/npdes/national-menu-best-management-practices-Urban Runoff: bmps-stormwater#edu), and National Management Measures (https://www.epa.gov/nps/urban-runoff-national-management-measures), and any similar publications.
- **3.1.7.** <u>Salt Storage Piles or Piles Containing Salt</u>. The operator must enclose or cover storage piles of salt, or piles containing salt, used for deicing or other commercial or industrial purposes, including maintenance of paved surfaces. The operator must implement appropriate measures (e.g., good housekeeping, diversions, containment) to minimize exposure resulting from adding to or removing materials from the pile. Piles do not need to be enclosed or covered if stormwater runoff from the piles is not discharged or if discharges from the piles are authorized under another NPDES permit.</u>

- **3.1.8.** <u>Employee Training</u>. The operator must train all employees who work in areas where industrial materials or activities are exposed to stormwater, or who are responsible for implementing activities necessary to meet the conditions of this permit (e.g., inspectors, maintenance personnel), including all members of the Pollution Prevention Team. Training for employees whose job duties include implementation of pollution prevention measures or Stormwater Pollution Prevention Team members must cover both the specific control measures used in the implementation of the BMPs in this Part, and monitoring, inspection, planning, reporting, and documentation requirements in other parts of this permit. Training for employees who work in areas where industrial materials or activities are exposed to stormwater, but whose job duties do not include implementation of pollution prevention measures should cover the specific control measures and BMPs used in the facility area in which they work. The Department recommends training be conducted at least annually (or more often if employee turnover is high).
- **3.1.9.** <u>Non-Stormwater Discharges</u>. The operator must eliminate non-stormwater discharges not authorized by an NPDES permit. See Part 1.6 for a list of non-stormwater discharges authorized by this permit.
- **3.1.10.** <u>Waste, Garbage and Floatable Debris</u>. The operator must take actions as appropriate to ensure that waste, garbage, and floatable debris are not discharged to receiving waters by keeping exposed areas free of such materials or by intercepting them before they are discharged.
- **3.1.11.** <u>Dust Generation and Vehicle Tracking of Industrial Materials</u>. The operator must take actions as appropriate to minimize generation of dust and off-site tracking of raw, final, or waste materials.
- **3.2.** <u>Water Quality Standards</u>. Any discharge of stormwater associated with industrial activity must be controlled as necessary to meet applicable water quality standards. New discharges or increased loadings from existing discharges must be consistent with the Arkansas Anti-Degradation Policy in Reg. 2. The Department expects that compliance with the other conditions in this permit will control discharges as necessary to meet applicable water quality standards. If at any time the facility becomes aware, or the Department determines, that the facility's discharge causes or contributes to an exceedance of applicable water quality standards, the permittee must take corrective action as required, document the corrective actions as required, and report the corrective actions to the Department.
- **3.3.** <u>Numeric Effluent Limitations based on Effluent Limitations Guidelines</u>. Permittees subject to one of the Effluent Limitation Guidelines identified in Part 1.4.3 must comply with the following limits:
 - **3.3.1.** The effluent limits referenced in the table below must be met, based on whether a facility has stormwater associated with the industrial activities listed below:

CFR Industry		Donomoton	Limitation	Monitoring Requirements	
Category	Subcategory	Parameter	Limitation	Frequency	Sample Type
Cement	Runoff from material	рН	6.0-9.0 s.u.	once/year	grab
Manufacturing 40 CFR 411	storage piles	Total Suspended Solids (TSS)	50 mg/l (Daily Max)	once/year	grab
Fertilizer Manufacturing 40 CFR 418	Runoff from phosphate fertilizer manufacturing facilities that comes into contact with any raw materials, finished product,	pН	6.0-9.0 s.u.	once/year	grab
		Total Phosphorus	105 mg/l (Daily Max)	once/year	grab
			35 mg/l (30-day Avg)	once/year	grab
		Fluoride	75 mg/l (Daily Max)	once/year	grab
	byproducts or waste products		25 mg/l (30-day Avg)	once/year	grab

CFR Industry		Deverator	Limitation	Monitoring Requirements	
Category	Subcategory	Parameter	Limitation	Frequency	Sample Type
Steam powered		pН	6.0-9.0 s.u.	once/year	grab
electric power generating 40 CFR 423	Runoff from coal piles	TSS^1	50 mg/l (Daily Max)	once/year	grab
	Runoff from manufacturing of asphalt paving or roofing emulsion	TSS	23 mg/l (Daily Max)	once/year	grab
materials man (tars and asphalt) asp			15.mg/l (30-day Avg)	once/year	grab
		pН	6.0-9.0 s.u.	once/year	grab
		Oil & Grease	15 mg/l (Daily Max)	once/year	grab
			10 mg/l (30-day Avg)	once/year	grab
Airport Deicing 40 CFR 449	Airport Deicing at Primary Airports ^{2,3}	Ammonia as Nitrogen	14.7 mg/L (Daily Max)	once/year	grab
Mineral Mining and Processing 40 CFR 436	Mine dewatering from crushed stone and construction sand & gravel facilities ⁴	рН	6.0-9.0 s.u.	once/year	grab

Coal pile runoff shall not be diluted with other stormwater or other flows in order to meet the TSS limitations. Any untreated overflow from facilities designed, constructed and operated to treat the volume of coal pile runoff which is associated with a 10-year, 24-hour rainfall event shall not be subject to the 50 mg/l Total Suspended Solids limitations.

- ² Existing and new primary airports with 1,000 or more annual jet departures ("non-propeller aircraft") that discharge wastewater associated with airfield pavement deicing commingled with stormwater must either use non-urea-containing deicers or meet the effluent limit provided.
- ³ New airport deicing sources must meet the New Source Performance Standards (NSPS) listed in 40 CFR 449.11, including the requirement of 40 CFR 449.11(a)(1) to collect at least 60 percent of available Aircraft Deicing Fluid.
- ⁴ Only mine dewatering from surface mining activities for crushed stone, and construction sand and gravel, are subject to the ELG-based limits. Mine dewatering from other surface mining activities (as noted in the definition in Part 8.20) are not subject to the ELG-based limits.
 - **3.3.2.** The facility must monitor each outfall discharging stormwater from any of the regulated activities described in the above table. The similar outfall monitoring provision as described in Part 3.8.1 is not available for numeric effluent limits monitoring.
- **3.4.** <u>Parameter Benchmark Monitoring.</u> All facilities covered under this general permit are authorized to discharge from all permitted stormwater outfalls. <u>All facilities</u> are required to conduct monitoring and sampling of stormwater at each outfall as specified below. The benchmark concentrations are not effluent limitations; a benchmark exceedance, therefore, is not a permit violation. Benchmark monitoring data are primarily to be used by the facility staff to determine the overall effectiveness of BMPs and control measures in controlling the discharge of pollutants to the environment and to assist the facility in knowing when additional corrective action(s) may be necessary.

Effluent Characteristics	Parameter Benchmark Value		Monitoring Requirements	
Enfuent Characteristics	Maximum Concentration		Frequency	Sample Type
pH	<u>Minimum</u> 6.0 S.U.	<u>Maximum</u> 9.0 S.U.	once/year	grab
Total Suspended Solids (TSS)	100 mg/L		once/year	grab

In addition to the above effluent characteristics, the following effluent characteristics, which are based on the Industrial Sub-Sectors as defined in Part 1.5, must also be monitored. (Please note that not all Sub-Sectors listed in Part 1.5 have additional characteristics. If the Industrial Sub-Sector is not listed below, only the above effluent characteristics are required.)

Industrial	Effluent Characteristics	Parameter Benchmark Value	Monitoring Requirements	
Sub-Sector	Effluent Characteristics	Maximum Concentration	Frequency	Sample Type
	COD	120 mg/L	once/year	grab
A1	O&G	15 mg/L	once/year	grab
	Total Zinc	0.684 mg/L	once/year	grab
	COD	120 mg/L	once/year	grab
A2	O&G	15 mg/L	once/year	grab
AZ	Total Arsenic	0.169 mg/L	once/year	grab
	Total Copper	0.0756 mg/L	once/year	grab
A 2	COD	120 mg/L	once/year	grab
A3	O&G	15 mg/L	once/year	grab
A 4	COD	120 mg/L	once/year	grab
A4	O&G	15 mg/L	once/year	grab
15	COD	120 mg/L	once/year	grab
A5	O&G	15 mg/L	once/year	grab
B1	COD	120 mg/L	once/year	grab
B2	COD	120 mg/L	once/year	grab
	COD	120 mg/L	once/year	grab
	Nitrate plus Nitrite Nitrogen	0.68 mg/L	once/year	grab
C1	Total Lead	0.519 mg/L	once/year	grab
C1	Total Iron	1.0 mg/L	once/year	grab
	Total Zinc	0.684 mg/L	once/year	grab
	Total Phosphorus	2.0 mg/L	once/year	grab
	COD	120 mg/L	once/year	grab
	Total Aluminum	0.75 mg/ L	once/year	grab
C2	Total Iron	1.0 mg/L	once/year	grab
	Nitrate plus Nitrite Nitrogen	0.68 mg/L	once/year	grab
	COD	120 mg/L	once/year	grab
C3	Nitrate plus Nitrite Nitrogen	0.68 mg/L	once/year	grab
	Total Zinc	0.684 mg/L	once/year	grab
64	COD	120 mg/L	once/year	grab
C4	Total Zinc	0.684 mg/L	once/year	grab
C5	COD	120 mg/L	once/year	grab
D1	O&G	15 mg/L	once/year	grab
D2	O&G	15 mg/L	once/year	grab
E1	Total Aluminum	0.75 mg/L	once/year	grab
E2	Total Iron	1.0 mg/L	once/year	grab
	Total Aluminum	0.75 mg/L	once/year	grab
F1	Total Zinc	0.684 mg/L	once/year	grab

Industrial	Effluent Changeteristics	Parameter Benchmark Value	Monitoring Requirements	
Sub-Sector	Effluent Characteristics	Maximum Concentration	Frequency	Sample Type
F2	Total Aluminum	0.75 mg/L	once/year	grab
	Total Copper	0.0756 mg/L	once/year	grab
$\Gamma \mathcal{L}$	Total Iron	1.0 mg/L	once/year	grab
	Total Zinc	0.684 mg/L	once/year	grab
F3	Total Copper	0.0756 mg/L	once/year	grab
ГЭ	Total Zinc	0.684 mg/L	once/year	grab
F4	Total Copper	0.0756 mg/L	once/year	grab
Г4	Total Zinc	0.684 mg/L	once/year	grab
G1	Nitrate plus Nitrite Nitrogen	0.68 mg/L	once/year	grab
	Total Antimony	0.636 mg/L	once/year	grab
	Total Arsenic	0.169 mg/ L	once/year	grab
	Total Beryllium	0.13 mg/L	once/year	grab
	Total Cadmium	0.0118 mg/L	once/year	grab
	Total Copper	0.0756 mg/L	once/year	grab
	Total Iron	1.0 mg/L	once/year	grab
G2	Total Lead	0.519 mg/L	once/year	grab
	Total Mercury	0.0024 mg/L	once/year	grab
	Total Nickel	6.43 mg/L	once/year	grab
	Total Selenium	0.020 mg/L	once/year	grab
	Total Silver	0.0107 mg/L	once/year	grab
	Total Zinc	0.684 mg/L	once/year	grab
TT 1	Total Aluminum	0.75 mg/L	once/year	grab
H1	Total Iron	1.0 mg/L	once/year	grab
I1	COD	120 mg/L	once/year	grab
J1	Nitrate plus Nitrite Nitrogen	0.68 mg/L	once/year	grab
	Ammonia	19 mg/L	once/year	grab
	Total Magnesium	0.0636 mg/L	once/year	grab
	Total Arsenic	0.169 mg/L	once/year	grab
	Total Cadmium	0.0118 mg/L	once/year	grab
K1	Total Cyanide	0.0224 mg/ L	once/year	grab
	Total Lead	0.519 mg/L	once/year	grab
	Total Mercury	0.0024 mg/ L	once/year	grab
	Total Selenium	0.020 mg/L	once/year	grab
	Total Silver	0.0107 mg/L	once/year	grab
L1	COD	120 mg/L	once/year	grab
L2	COD	120 mg/L	once/year	grab
	Total Iron	1.0 mg/L	once/year	grab
	COD	120 mg/L	once/year	grab
	Total Aluminum	0.75 mg/L	once/year	grab
M1	Total Iron	1.0 mg/L	once/year	grab
	Total Lead	0.519 mg/L	once/year	grab

Industrial	Effluent Characteristics	Parameter Benchmark Value	Monitoring Requirements	
Sub-Sector	Enfluent Characteristics	Maximum Concentration	Frequency	Sample Type
_	COD	120 mg/L	once/year	grab
	O&G	15 mg/L	once/year	grab
	Total Aluminum	0.75 mg/L	once/year	grab
N1	Total Copper	0.0756 mg/L	once/year	grab
	Total Iron	1.0 mg/L	once/year	grab
	Total Lead	0.519 mg/L	once/year	grab
	Total Zinc	0.684 mg/L	once/year	grab
NO	COD	120 mg/L	once/year	grab
N2	O&G	15 mg/L	once/year	grab
O1	Total Iron	1.0 mg/L	once/year	grab
D1	COD	120 mg/L	once/year	grab
P1	O&G	15 mg/L	once/year	grab
	COD	120 mg/L	once/year	grab
	Total Aluminum	0.75 mg/L	once/year	grab
Q1	Total Iron	1.0 mg/L	once/year	grab
-	Total Lead	0.519 mg/L	once/year	grab
	Total Zinc	0.684 mg/L	once/year	grab
S1	Ammonia ¹	19 mg/L	once/year	grab
T1	COD	120 mg/L	once/year	grab
TT1	COD	120 mg/L	once/year	grab
U1	O&G	15 mg/L	once/year	grab
	Nitrate plus Nitrite Nitrogen	0.68 mg/L	once/year	grab
U2	COD	120 mg/L	once/year	grab
	O&G	15 mg/L	once/year	grab
112	COD	120 mg/L	once/year	grab
U3	O&G	15 mg/L	once/year	grab
Y1	Total Zinc	0.684 mg/L	once/year	grab
	O&G	15 mg/L	once/year	grab
	Total Aluminum	0.75 mg/L	once/year	grab
AA1	Total Iron	1.0 mg/L	once/year	grab
	Total Zinc	0.684 mg/L	once/year	grab
	Nitrate plus Nitrite Nitrogen	0.68 mg/L	once/year	grab
	O&G	15 mg/L	once/year	grab
AA2	Total Zinc	0.684 mg/L	once/year	grab
	Nitrate plus Nitrite Nitrogen	0.68 mg/L	once/year	grab
AB1	O&G	15 mg/L	once/year	grab
AD1	COD	120 mg/L	once/year	grab

¹ For airports where a single permittee or a combination of permitted facilities use more than 100,000 gallons of glycol-based deicing chemicals or 100 tons or more of urea on an average annual basis, monitor all parameters in ONLY those outfalls that collect runoff from areas where deicing activities occur. Monitoring is not required for facilities with deicing activities that do not meet the above thresholds.

- **3.5.** <u>Additional Monitoring Required by The Department.</u> The Department may notify the facility of additional discharge monitoring requirements. Any such notice will briefly state the reasons for the monitoring, locations, and parameters to be monitored, frequency and period of monitoring, sample types, and reporting requirements. If a facility discharges to an impaired water with a Department approved or established TMDL, the Department will inform the facility if any additional monitoring requirements or controls are necessary for the discharge to be consistent with the assumptions of any available wasteload allocation in the TMDL.</u>
- **3.6.** <u>Monitoring Period</u>. The monitoring period is from January 1 to December 31 of a calendar year. The facility must monitor at least once within a calendar year.

Monitoring requirements in this permit begin on the effective date of the permit.

- **3.7.** <u>Monitoring Location</u>. All samples must be taken at monitoring points specified in the NOI and SWPPP before the stormwater joins or is influenced by any other waste stream, or waterbody, unless otherwise approved in writing by the Department.
- **3.8.** <u>Sampling Associated with Monitoring Requirements.</u> Sampling shall be conducted to capture stormwater with the greatest exposure to significant sources of pollution. Each stormwater outfall must be sampled and analyzed separately unless an outfall has been determined to be similar in accordance with Part 3.8.1 below.
 - **3.8.1.** <u>Similar Outfalls.</u> When a stormwater outfall may be similar to another outfall at the facility, i.e., similar effluents based on a consideration of industrial activity, significant materials and management practices, and activities within the area drained by the outfall, the permittee may sample only the discharge point with the highest concentration of pollutants. The permittee must get approval of the similar outfall designation from the Department prior to monitoring. This provision is not available for discharges subject to the Effluent Limitations Guidelines in Part 1.4.3. The SWPPP must include documentation on how these determinations were made and the description of each point of discharge. The documentation should include the following information:
 - 3.8.1.1. Location (latitude and longitude) of each of the similar outfalls;
 - 3.8.1.2. Description of the general industrial activities conducted in the drainage area of each outfall;
 - 3.8.1.3. Description of the control measures implemented in the drainage area of each outfall;
 - 3.8.1.4. Description of the exposed materials located in the drainage area of each outfall that are likely to be significant contributors of pollutants to stormwater discharges; and
 - 3.8.1.5. Why the outfalls are expected to discharge similar effluents.
 - **3.8.2.** <u>Sampling Procedures.</u> Samples and measurements taken as required shall be representative of the volume and nature of the monitored discharge. Stormwater must be sampled according to requirements below unless the Permittee submits an alternative plan as a modification of coverage and it is approved by the Department. Any approved alternative plan should be included in the SWPPP. If a Permittee is unable to sample during a monitoring period, they must document a justification in the Stormwater Annual Report for that period.

Sampling requirements and instructions are as follows:

3.8.2.1. <u>Grab Sample.</u> A minimum of one grab sample must be taken from each outfall within the first 30 minutes of a discharge resulting from a measurable storm event, as described in Part 3.8.2.2, or within the first 30 minutes of a discharge from holding ponds or basins, as described in Part 3.8.2.3. If it is not possible to collect the sample within the first 30 minutes of a discharge, the sample must be collected as soon as practical, and documentation must be kept with the SWPPP explaining why it was not possible to take samples within the first 30 minutes.

- 3.8.2.2. <u>Measurable Storm Events.</u> All required monitoring must be performed on a storm event that results in an actual discharge from the site ("measurable storm event") that follows the preceding measurable storm event by at least 72 hours (3 days). The 72-hour (3-day) storm interval does not apply if the facility is able to document that less than a 72-hour (3-day) interval is representative for local storm events during the sampling period. In the case of frozen precipitation, the measurable storm event begins when melting produces a measurable discharge at the facility and ends when measurable discharge ceases at the facility.
- 3.8.2.3. <u>Holding Ponds and Basins</u>. Discharges from stormwater holding ponds and basins may be unrelated to the occurrence of a measurable storm event, as described in Part 3.8.2.2. Samples must be taken within the first 30 minutes of a discharge from holding ponds and basins, regardless of the occurrence of a measurable storm event. Both controlled and uncontrolled discharges are acceptable for sampling.
- 3.8.2.4. <u>Adverse Weather Conditions.</u> Adverse conditions are those that are dangerous or create inaccessibility for personnel, such as local flooding, high winds, electrical storms, or situations that otherwise make sampling impractical, such as drought or extended frozen conditions. When adverse weather conditions prevent the collection of samples according to the relevant monitoring schedule, a substitute sample must be taken during the subsequent qualifying storm event. The facility must document any failure to monitor as indicating the basis for not sampling during the usual reporting period.
- 3.8.2.5. <u>Sampling Method.</u> Analytical methods used to meet the monitoring requirements specified in this permit shall conform to the latest revision of the *Guidelines Establishing Test Procedures for the Analysis of Pollutants* contained in 40 CFR Part 136 or to the latest revision of *Standard Methods for the Examination of Water and Wastewater* (APHA), unless otherwise specified in this permit or approved in writing by the Department provided that such otherwise approved analytical method is the equivalent of that found in the guidance cited in this section or will result in more accurate analytical results or will have a lower detection limit. Note that 40 CFR Part 136 and *Standard Methods for the Examination of Waste and Wastewater* establish the maximum holding times for each parameter which must be met for sampling results to be considered valid. Some parameters have short holding times, such as pH, which should be analyzed immediately to be considered valid.
- 3.8.2.6. <u>Records.</u> For each sampling event, except for sampling from holding ponds and basins, the permittee shall record the date of the storm event sampled, rainfall measurements or estimates (in inches) of the storm event which generated the sampled runoff, and the duration between the storm event sampled and the end of the previous measurable storm event. The above information does not need to be recorded for sampling events for discharges from holding ponds and basins.

3.9. Exceptions to Monitoring Requirements.

- **3.9.1.** <u>Inactive and Unstaffed Facilities</u>. Facilities that are inactive and unstaffed during an entire monitoring period will not be required to monitor during the inactive and unstaffed period. To be eligible for an inactive and unstaffed facility waiver, the permittee must certify the site is unstaffed and inactive and the pollutant generating activities are not occurring at the site. The certification must be signed in accordance with signatory requirements of Part 7.8 and kept with the Stormwater Pollution Prevention Plan. Unstaffed is defined as no staff assigned to the industrial or pollutant generating activities. A site may be "unstaffed" even when security personnel are present, provided that pollutant generating activities are not included in their duties.
- **3.9.2.** <u>Sampling Waiver</u>. If a parameter is assigned to the facility per Part 3.4, the permittee may request in writing for sampling for that parameter to be waived. Adequate justification or data must be provided to the Department indicating as to why the assigned characteristic is not present at levels that would adversely affect the environment. The Department will review the request and all available information and provide a decision via correspondence.

- **3.10.** <u>Alternatives to Parameter Benchmark Values</u>. The permittee may develop alternatives to the parameter benchmark values, as follows.
 - **3.10.1.** The SWPPP must contain a full and complete description of the alternative(s) to the established parameter benchmark values listed in this permit, along with the justification for the selected alternative(s), why the alternative(s) is considered equivalent to the listed parameter benchmark value in protecting water quality (if the permittee is establishing a different value than the established parameter benchmark value), how the alternative(s) will be evaluated to determine equivalency with the established parameter benchmark value, and documenting on an annual basis the permittee's ability to successfully achieve the alternative(s) to the established parameter benchmark values.
 - **3.10.2.** The permittee shall submit the section of the SWPPP with the alternative(s) and the rationale to the Department for review. The Department shall review the alternatives and notify the facility of such a decision in writing within 60 days of receipt of the request. The permittee shall use the parameter benchmark values provided in Part 3.4 until written approval by the Department of the alternative benchmark value(s) is received.
- **3.11.** <u>Response to Monitoring Results Above Parameter Benchmark Values.</u> This permit stipulates parameter benchmark value concentrations that may be applicable to a facility's discharge. The benchmark concentrations are not effluent limitations. Therefore, a benchmark exceedance is not a permit violation. Benchmark monitoring data are primarily for the facility to use for determining the overall effectiveness of control measures and to assist in knowing when additional corrective action(s) may be necessary to comply with permit requirements.
 - **3.11.1.** Data exceeding benchmarks: If a sampling result for any parameter exceeds the parameter benchmark value, the facility shall investigate the cause or source of the elevated pollutant levels, review the SWPPP, and determine and document a Corrective Action Plan to address the benchmark exceedance. The facility shall commence with the above process within 30 calendar days of the exceedance while immediately taking all readily apparent, reasonable steps necessary to minimize or prevent the discharge of pollutants until a permanent solution is installed and made operational, including cleaning up any contaminated surfaces so that the material will not discharge in subsequent storm events.

The Corrective Action Plan must contain the following: the results of the review; the corrective actions the permittee will take to address the benchmark excursion, including whether a SWPPP modification is necessary; and an implementation schedule with milestone dates and including alternative methods for implementing existing site controls or methods for implementing additional effective site controls, if the site controls have not already been implemented.

The permittee must document the date that corrective actions are initiated and are completed or expected to be completed. This documentation must be included in an annual report and a copy retained onsite with the SWPPP.

- **3.11.2.** <u>Natural background pollutant level</u>: If the permittee determines, and the Department acknowledges, that the exceedances of a benchmark value is attributable solely to the presence of that pollutant in the natural background, the permittee is not required to perform corrective actions or additional benchmark monitoring, provided that the following are met:
 - 3.11.2.1. The concentration of the benchmark monitoring results is less than or equal to the concentration of that pollutant in the natural background (data from previous monitoring may be used if it is less than 5 years old);
 - 3.11.2.2. The permittee documents and maintains with the SWPPP the supporting rationale for concluding that benchmark exceedances are in fact attributable solely to natural background pollutant levels. This must include in the supporting rationale any site specific data previously collected by the facility or others (including literature studies) that describe the levels of natural background pollutants in the stormwater discharge; and

3.11.2.3. The Department must be notified that the benchmark exceedances are attributable solely to natural background pollutant levels. Natural background pollutants include those substances that are naturally occurring in soils or groundwater. Natural background pollutants do not include legacy pollutants from earlier activity on-site or pollutants in run-on from neighboring sources which are not naturally occurring.

Compliance with the requirements of the above conditions does not relieve the permittee of the duty to comply with any other applicable conditions of this permit

PART 4: STORMWATER POLLUTION PREVENTION PLAN (SWPPP)

Each facility covered by this permit shall develop, implement, and comply with a SWPPP. The SWPPP shall be prepared in accordance with commonly accepted engineering practices. The SWPPP shall identify potential sources of pollution which may reasonably be expected to affect the quality of stormwater discharges associated with industrial activity from the facility. Required elements of the SWPPP, implemented in the form of BMPs in lieu of numerical limitations, are considered to be technology-based non-numeric limits based on 40 CFR 122.44(k)(3). The permittee must select, design, install, and implement control measures to comply with the Best Management Practices in Part 3.1, to meet the water quality-based effluent limitations in Part 3.2, and meet the limits contained in applicable Effluent Limitations Guidelines in Part 3.3; the SWPPP is the documentation of this process. The SWPPP must also include any additional BMPs as necessary to comply with state water quality standards and parameter benchmark values. New facilities must have a SWPPP developed and implemented before beginning operation. However, some components of a SWPPP are added over time (e.g. results of dry and wet weather inspections) and cannot be included in the first SWPPP. The Permittee must update the SWPPP as required by permit conditions. Facilities must implement the provisions of the SWPPP required under conditions of this permit.

4.1 Deadlines for SWPPP Preparation and Compliance. Deadlines for SWPPP preparation and compliance for stormwater discharge associated with industrial activity are as follows. Upon a showing of good cause, the Director may establish a later date in writing for preparing and coming into compliance with a SWPPP for a stormwater discharge associated with industrial activity that submits an NOI in accordance with requirements of this permit.

Category	Completion or Updating of SWPPP		
New Dischargers	Shall be developed and then submitted to the Department with the Application Package		
Existing Dischargers Authorized Under 2014 IGP	Shall be updated by the effective date of this permit. Submittal is not required.		

4.2 Contents of SWPPP.

For coverage under this permit, the SWPPP shall include, at a minimum, the following elements:

- Facility information (see Part 4.2.1)
- Stormwater pollution prevention team (see Part 4.2.2);
- Facility description (see Part 4.2.3);
- Description of potential pollutant sources (see Part 4.2.4);
- Measures and controls (see Part 4.2.5);
- Schedules and procedures (see Part 4.2.6);
- Additional requirements (see Part 4.2.7) and
- Signature requirements (see Part 4.2.8).
- **4.2.1** <u>Facility Information</u>. Each SWPPP shall include the facility name, general permit tracking number, facility physical address, and the facility's SIC and NAICS codes.
- **4.2.2** <u>Stormwater Pollution Prevention Team</u>. Each SWPPP shall identify a specific individual or position within the facility organization as members of a Stormwater Pollution Prevention Team that are responsible for developing the SWPPP and assisting the facility or plant manager in its implementation, maintenance, and revision. The SWPPP shall clearly identify the responsibilities of each team member. The activities and responsibilities of the team shall address all aspects of the facility's SWPPP.

Please note that common positions (i.e. secretary, operator, etc.) may not be used. A specific position or individual's name must be listed.

- **4.2.3** <u>Facility Description</u>: The facility description will describe the industrial activities conducted at the site (detailed process description), the general layout of the facility including buildings and storage of raw materials, and the flow of goods and materials through the facility. It should include seasonal variations including peaks in production and any changes in work based on season or weather (e.g. moving work outdoors on dry days). As part of the facility description, a site map should be provided showing the following, as applicable:
 - 4.2.3.1 the size of the property in acres;
 - 4.2.3.2 the location and extent of significant structures and impervious surfaces;
 - 4.2.3.3 directions of stormwater flow (use arrows);
 - 4.2.3.4 locations of all existing structural control measures;
 - 4.2.3.5 locations of all receiving waters in the immediate vicinity of the facility,
 - 4.2.3.6 locations of all stormwater conveyances including ditches, pipes, and swales;
 - 4.2.3.7 locations of potential pollutant sources;
 - 4.2.3.8 locations of all stormwater monitoring points;
 - 4.2.3.9 locations of stormwater inlets and outfalls, with a unique identification code for each outfall, indicating if one or more outfalls is being treated as "substantially identical", and an approximate outline of the areas draining to each outfall;
 - 4.2.3.10 municipal separate storm sewer systems (MS4), where the stormwater discharges to them (if applicable);
 - 4.2.3.11 locations and descriptions of all non-stormwater discharges identified;
 - 4.2.3.12 locations of the following activities where such activities are exposed to precipitation: fueling stations; vehicle and equipment maintenance or cleaning areas; loading/unloading areas; locations used for the treatment, storage, or disposal of wastes; liquid storage tanks; processing and storage areas; immediate access roads and rail lines used or traveled by carriers of raw materials, manufactured products, waste material, or by-products used or created by the facility; transfer areas for substances in bulk; and machinery; and
 - 4.2.3.13 locations and sources of run-on to the site from adjacent property that contains significant quantities of pollutants.
- **4.2.4** <u>Description of potential pollutant sources</u>. The SWPPP must document the areas at the facility where industrial materials or activities are exposed to stormwater and from which allowable non-stormwater discharges are released. For the definition of "industrial materials or activities," see Part 8.13. For each area identified, the description must include:
 - 4.2.4.1 <u>Industrial Activities in the area</u>. A list of the industrial activities exposed to stormwater (e.g., material storage; equipment fueling, maintenance, and cleaning; cutting steel beams).
 - 4.2.4.2 <u>Pollutants</u>. A list of the pollutant(s) or pollutant constituents (e.g., crankcase oil, zinc, sulfuric acid, and cleaning solvents) associated with each identified activity. The pollutant list must include all significant materials that have been handled, treated, stored, or disposed, and that have been exposed to stormwater in the 3 years prior to the date the SWPPP is prepared or amended.
 - 4.2.4.3 <u>Spills and Leaks</u>. The SWPPP must document where potential spills and leaks could occur that could contribute pollutants to stormwater discharges, and the corresponding outfall(s) that would be affected by such spills and leaks.

A list of significant spills and significant leaks of toxic or hazardous pollutants that occurred at areas exposed to precipitation or that otherwise drain to a stormwater conveyance at the facility in the three years prior to the date the SWPPP was prepared or amended. This list shall be updated as appropriate during the term of the permit.

4.2.4.4 <u>Non-Stormwater Discharges</u>. The SWPPP shall include measures to identify and eliminate the discharge of process wastewater, domestic wastewater, non-contact cooling water, and other illicit discharges to stormwater systems or to waters of the State. The SWPPP shall identify and ensure the implementation of appropriate pollution prevention measures for non-stormwater component(s) of the discharge allowed by Part 1.6.

The SWPPP shall also include a certification that the discharge has been tested or evaluated for the presence of illicit non-stormwater discharges and that all identified unauthorized discharges have been eliminated. The certification shall include the identification of potential significant sources of non-stormwater at the site, a description of the results of any test or evaluation for the presence of non-stormwater discharges, the evaluation criteria and testing method used, the date of any testing or evaluation, and the on-site drainage points that were directly observed during a test. Certifications shall be signed in accordance with Part 7.8 of this permit. Such certification may not be feasible if the facility operating the stormwater discharge associated with industrial activity does not have access to an outfall, manhole or other point of access to the ultimate conduit which receives the discharge. In such cases, the source identification section of the SWPPP shall indicate why the certification required by this part was not feasible, along with the identification of potential significant sources of non-stormwater at the site.

- 4.2.4.5 <u>Salt Storage</u>. The SWPPP must document the location of any storage piles containing salt used for deicing or other commercial or industrial purposes.
- 4.2.4.6 <u>Sampling Data</u>. A summary of existing discharge sampling data describing pollutants in stormwater discharges from the facility, including a summary of sampling data collected during the term of this permit.
- **4.2.5** <u>Measures and Controls</u>. Each facility covered by this permit shall develop a description of stormwater management controls appropriate for the facility and implement such controls. The appropriateness and priorities of controls in the SWPPP shall reflect identified potential sources of pollutants at the facility. The selection, design, installation, and implementation of these control measures must be in accordance with good engineering practices and manufacturer's specifications. Note that a permittee may deviate from such manufacturer's specifications where justification is provided for such deviation and include documentation of the rationale in the part of the SWPPP that describes the control measures. If control measures are found not to be achieving their intended effect of minimizing pollutant discharges, the control measures must be modified as expeditiously as practicable.

The following should be considered when selecting and designing control measures:

- 4.2.5.1 preventing stormwater from coming into contact with polluting materials is generally more effective, and less costly, than trying to remove pollutants from stormwater;
- 4.2.5.2 using control measures in combination is more effective than using control measures in isolation for minimizing pollutants in stormwater discharges;
- 4.2.5.3 assessing the type and quantity of pollutants, including their potential to impact receiving water quality, is critical to designing effective control measures that will achieve the limits in this permit;
- 4.2.5.4 minimizing impervious areas at the facility and infiltrating runoff onsite (including bioretention cells, green roofs, and pervious pavement, among other approaches) can reduce runoff and improve groundwater recharge and stream base flows in local streams, although care must be taken to avoid ground water contamination;
- 4.2.5.5 attenuating flow using open vegetated swales and natural depressions can reduce in-stream impacts of erosive flows;
- 4.2.5.6 conserving or restoring of riparian buffers will help protect streams from stormwater runoff and improve water quality; and

4.2.5.7 using treatment interceptors (e.g., swirl separators and sand filters) may be appropriate in some instances to minimize the discharge of pollutants.

For guidance on potential pollutant sources and controls that should be considered in development of the SWPPP for a specific type of industry, refer to EPA's Multi-Sector General Permit (available online via link at: (<u>https://www.epa.gov/npdes/stormwater-discharges-industrial-activities#msgpdocuments</u>). The description of stormwater management controls in the SWPPP shall address the following minimum components, including a schedule for implementation:

4.2.6 Schedules and Procedures.

- 4.2.6.1 Documentation of Control Measures Used to Comply with the Best Management Practices in Part 3. The following must be documented in the SWPPP:
 - 4.2.6.1.1 <u>Good Housekeeping (See Part 3.1.2)</u> A schedule for regular pickup and disposal of waste materials, along with routine inspections for leaks and conditions of drums, tanks and containers;
 - 4.2.6.1.2 <u>Maintenance (See Part 3.1.3)</u> Preventative maintenance procedures, including regular inspections, testing, maintenance, and repair of all industrial equipment and systems, and control measures, to avoid situations that may result in leaks, spills, and other releases, and any back-up practices in place should a runoff event occur while a control measure is off-line;
 - 4.2.6.1.3 <u>Spill Prevention and Response Procedures (See Part 3.1.4)</u> Procedures for preventing and responding to spills and leaks. The procedures may reference the existence of other plans for Spill Prevention Control and Countermeasure (SPCC) developed for the facility under Section 311 of the CWA or BMP programs otherwise required by an NPDES permit for the facility, provided that a copy of that other plan is kept onsite and made available for review consistent with Part 5.2; and
 - 4.2.6.1.4 <u>Employee Training (Part 3.1.8)</u> A schedule for all types of necessary training.

4.2.6.2 **Documentation of Monitoring.**

- 4.2.6.2.1 The operator must document in the SWPPP the procedures for conducting the analytical monitoring specified by this permit, where applicable to the facility, including:
 - 4.2.6.2.1.1 Benchmark monitoring (see Part 3.4);
 - 4.2.6.2.1.2 Effluent limitations guidelines monitoring (see Part 3.3); and
 - 4.2.6.2.1.3 Other monitoring as required by the Department.
- 4.2.6.2.2 For each type of monitoring, the SWPPP must document:
 - 4.2.6.2.2.1 Locations where samples are collected, including any determination (and supporting documentation) that two or more outfalls are substantially identical;
 - 4.2.6.2.2.2 Parameters for sampling and the frequency of sampling for each parameter;
 - 4.2.6.2.2.3 Any numeric control values (benchmarks, effluent limitations guidelines, TMDL-related requirements, or other requirements) applicable to discharges from each outfall; and
 - 4.2.6.2.2.4 Procedures (e.g., responsible staff, logistics, laboratory to be used, etc.) for gathering storm event data, as specified in Part 3.8.2.

- 4.2.6.3 **Documentation of Inspections.** The operator must document in the SWPPP the procedures for performing, as appropriate, the inspections specified by this permit, including:
 - Routine facility inspections (see Part 5.1.1);
 - Comprehensive site inspections (see Part 5.1.2).

For each type of inspection performed, the SWPPP must identify:

- 4.2.6.3.1 Person(s) or positions of person(s) responsible for inspection;
- 4.2.6.3.2 Schedules for conducting inspections; and
- 4.2.6.3.3 Specific items to be covered by the inspection, including schedules for specific outfalls.
- 4.2.6.4 <u>Recordkeeping and Internal Reporting Procedures</u>. A description of incidents such as spills or other discharges, along with other information describing the quality and quantity of stormwater discharges shall be included in the SWPPP required under this part. Inspections, employee training, and maintenance activities performed on control measures that are used in the implementation of the Best Management Practices or to achieve the effluent limits required by this permit shall be documented and records of such activities shall be incorporated into the SWPPP.

4.2.7 Additional Requirements.

- 4.2.7.1 Documentation of Permit Eligibility Related to the 303(d) list (Impaired Water Bodies) and Total Maximum Daily Loads (TMDL). The SWPPP should include information on whether or not the stormwater discharge from the facility enters a water body that is on the most recently approved 303(d) list, or has an approved TMDL. If the stormwater discharge does enter a water body that is on the most recently approved 303(d) list, or has an approved TMDL, then the SWPPP should address the following items below:
 - 4.2.7.1.1 document that the pollutant(s) for which the waterbody is impaired is not present at the facility, and retain documentation of the finding with the SWPPP; or
 - 4.2.7.1.2 incorporate into the SWPPP any additional BMPs needed to prevent to the maximum extent practicable exposure of pollutants to stormwater for which the waterbody is impaired and to sufficiently protect water quality. The Department will review this information; or
 - 4.2.7.1.3 identification of measures taken by the facility to ensure that its discharge of pollutants from the site is consistent with the assumptions and allocations of the TMDL; and
 - 4.2.7.1.4 If a specific numeric wasteload allocation has been established that would apply to the facility's discharges, the operator must incorporate that allocation into its SWPPP and implement necessary steps to meet that allocation and implement necessary steps to meet that allocation. The Department will review this information.

If the Department determines during the review process that the facility will be discharging to a receiving water that is on the most recently approved 303(d) list, or has an approved TMDL, then the Department may require the applicant to include additional BMPs in the SWPPP.

- 4.2.7.2 Direct Discharges into an Extraordinary Resource Water (ERW), Natural and Scenic Waterway (NSW), or Ecologically Sensitive Waterbody (ESW). The SWPPP should include information on whether or not the stormwater discharges from the facility enters a water body that is listed as an ERW, NSW, or ESW. If the stormwater discharge does enter a waterbody that is listed as an ERW, NSW, or ESW, then the SWPPP should address the following items:
 - 4.2.7.2.1 document the name of the listed waterbody and the approximate distance between the outfall and the listed waterbody; and

4.2.7.2.2 incorporate into the SWPPP additional BMPs needed to prevent to the maximum extent practicable exposure of pollutants to stormwater that could potentially impact water quality.

If the Department determines during the review process that the facility will be discharging to a receiving water listed as an ERW, NSW, or ESW, then the Department will notify the applicant to include additional Best Management Practices in the SWPPP.

- 4.2.7.3 <u>Attainment of Water Quality Standards After Authorization.</u> The permittee must select, install, implement and maintain BMPs that will minimize or eliminate pollutants in the discharge as necessary to meet applicable water quality standards. At any time after authorization, the Department may determine that the stormwater discharges may cause, have reasonable potential to cause, or contribute to an excursion above any applicable water quality standard. If such a determination is made, the Department will require the permittee to:
 - 4.2.7.3.1 Develop a supplemental BMP action plan describing SWPPP modifications to address adequately the identified water quality concerns;
 - 4.2.7.3.2 Submit valid and verifiable data and information that are representative of ambient conditions and indicate that the receiving water is attaining water quality standards; or
 - 4.2.7.3.3 Cease discharges of pollutants from the facility and submit an individual permit application according to Part 7.22.
 - 4.2.7.3.4 All written responses required under this part must include a signed certification consistent with Parts 7.8 and 7.9.
- 4.2.7.4 Enhanced/Additional BMPs: The Permittee shall provide a schedule in the SWPPP for implementation of any additional or enhanced BMPs that are necessary because of a notice from the Department, facility changes, or self-inspection. Complying with this provision does not limit the potential liability for enforcement action where the Permittee has failed to implement required BMPs or where stormwater discharges violate water quality standards. The Department may issue a notice to the Permittee when the SWPPP does not meet one or more of the minimum requirements of the permit or when it is not adequate to ensure compliance with standards. The Permittee shall modify the SWPPP and the BMPs to correct the deficiencies identified in the notice. The Department may require additional BMPs where the Permittee exceeds benchmark values for required sampling. The Permittee shall modify the SWPPP whenever there is a change in design, construction, operation or maintenance of any BMP which cause(s) the SWPPP to be less effective in controlling the pollutants.
- **4.2.8** <u>Certification</u>. All SWPPP must contain a certification, per Part 7.9 of this permit, and must be signed in accordance with the provisions of 40 CFR 122.22, as adopted by reference in Reg. 6, and Part 7.8 of this permit.
- **4.3** <u>Other Pollution Control Plans</u>: The Permittee may incorporate by reference applicable portions of plans prepared for other purposes at their facility. Plans or portions of plans incorporated into a SWPPP become enforceable requirements of this permit if the other plans are not regulated through other programs and must meet the availability requirements of the SWPPP.
- **4.4** <u>SWPPP Availability.</u> The permittee must retain a copy of the current SWPPP required by this permit at the facility, and it must be immediately available to the Department, the operator of an MS4 receiving discharges from the site; and representatives of the USF&WS at the time of an onsite inspection or upon request. The Department may provide access to portions of a facility's SWPPP to a member of the public upon request.
- **4.5** <u>SWPPP Updates.</u> The permittee must review the SWPPP when any of the following conditions occur or are detected during an inspection, monitoring, or other means:

- **4.5.1** An unauthorized release or discharge (e.g., spill, leak, or discharge of non-stormwater not authorized by this or another NPDES permit) occurs at the facility
- **4.5.2** A discharge violates a numeric effluent limit
- **4.5.3** Proposed control measures are not stringent enough for the discharge to meet applicable water quality standards
- **4.5.4** A required control measure was never installed, was installed incorrectly, or is not being properly operated or maintained
- **4.5.5** Visual assessments indicate obvious signs of stormwater pollution (e.g., color, odor, floating solids, settled solids, suspended solids, foam)
- **4.5.6** Construction or a change in design, operation, or maintenance at the facility that significantly changes the nature of pollutants discharged in stormwater from your facility, or significantly increases the quantity of pollutants discharged

The permittee's review of the SWPPP is to determine if and where revisions may be needed to eliminate the condition, prevent its reoccurrence, and ensure that effluent limitations are met.

PART 5: EVALUATIONS AND RECORDKEEPING REQUIREMENTS

5.1 Evaluations and Inspections.

5.1.1 <u>Visual Site Inspections.</u> Qualified facility personnel shall be identified to conduct routine facility inspections of all areas of the facility where industrial materials or activities are exposed to stormwater, all stormwater control measures used to comply with this permit, and stormwater outfalls (if accessible) for the presence of floating materials, visible sheen, discoloration, turbidity, odor, etc. Inspections should be performed not less than four (4) times a year.

At least one of the four required inspections must be conducted during a period when a stormwater discharge is occurring.

One inspection shall check for the presence of non-stormwater discharges, such as domestic wastewater, noncontact cooling water, or process wastewater (including leachate), to the stormwater drainage system that are not authorized under this general permit. This shall be done preferably during dry weather, when it is easier to find non-stormwater discharges. If a non-stormwater discharge is discovered, the Permittee shall notify the Department and eliminate the illicit discharge within 30 days.

The permittee must document the findings of each visual inspection performed and maintain this documentation onsite with the SWPPP. At a minimum, documentation of each site inspection must include: date of inspection, personnel making the inspection, major observations, and a summary of actions that need to be taken as a result of the inspection.

<u>Inactive and Unstaffed Sites</u>: The requirement to conduct visual site inspections on a quarterly basis does not apply at a facility that is inactive and unstaffed in accordance with Part 3.9.1, as long as there are no industrial materials or activities exposed to stormwater. Such a facility is only required to conduct an annual comprehensive site inspection in accordance with the requirements of Part 5.1.2.

- **5.1.2** <u>Comprehensive Site Compliance Evaluation</u>. Qualified personnel shall conduct site compliance evaluations at appropriate intervals specified in the SWPPP, in no case less than once per year.
 - 5.1.2.1 Areas contributing to a stormwater discharge associated with industrial activity shall be visually inspected for evidence of, or the potential for, pollutants entering the drainage system. Measures to reduce pollutant loadings shall be evaluated to determine whether they are adequate and properly implemented in accordance with the terms of the permit and SWPPP, or whether additional control measures are needed. Structural stormwater management measures, sediment and control measures, and other structural pollution prevention measures identified in the plan shall be observed to ensure that they are properly maintained and operated correctly. A visual inspection of equipment needed to implement the spill response shall be conducted.
 - 5.1.2.2 Based on the results of the inspection, the description of potential pollutant sources identified in the SWPPP in accordance with Description of Potential Pollutant Sources of this permit (Part 4.2.4) and pollution prevention measures identified in the SWPPP in accordance with Measures and Controls of this permit (Part 4.2.5) shall be revised as appropriate within 30 days of such inspection. Implementation of any changes to the SWPPP made shall be performed in a timely manner, but in no case more than 90 days from the inspection.
 - 5.1.2.3 A report summarizing the scope of the inspection, personnel making the inspection, date(s) of the inspection, major observations relating to the implementation of the SWPPP, and actions taken shall be made and retained as part of the SWPPP in accordance with Part 5.2.1. The report shall be signed in accordance with Part 7.8 of this permit.

5.1.2.4 The annual comprehensive site compliance evaluation may also be used as one of the routine inspections, as long as all requirements of both types of inspections are have been fulfilled.

5.2 <u>Recordkeeping Requirements.</u>

- **5.2.1** <u>Records.</u> The Permittee shall retain records of all monitoring information, inspection reports, SWPPP, NOI, and any other documentation of compliance with permit requirements for a period of at least three (3) years from the date of termination. Such information shall include all calibration and maintenance records and all original recordings for continuous monitoring instrumentation, copies of all reports required by this permit, and records of all data used to complete the application for this permit. This period of retention shall be extended during the course of any unresolved litigation regarding the discharge of pollutants by the Permittee or when requested by the Department. The falsification of information submitted to the Department shall constitute a violation of the terms and conditions of this permit. These records can be kept electronically if all permit recordkeeping requirements are met, such as record retention, availability of records, and signatory requirements. If electronic records are kept, information regarding where the records can be accessed must be included in the facility's SWPPP.
- **5.2.2** <u>Records Contents</u>. For each measurement or sample taken, the Permittee shall record the following information: (1) the date, exact place, method, and time of sampling or measurement; (2) the individual who performed the sampling or measurement; (3) the dates the analyses were performed; (4) the individual who performed the analyses; (5) the analytical techniques or methods used; and (6) the results of all analyses.
- **5.2.3** <u>Airport Deicing at Primary Airports Records</u>. Facilities subject to the Effluent Limitations Guideline for Airport Deicing (40 CFR 449) shall comply with the monitoring, reporting, and recordkeeping requirements in 40 CFR 449.20(a)(1) and (2).
- **5.2.4** <u>Stormwater Annual Report (SWAR) Requirements</u>. The SWAR covers the previous 12 month January December calendar year and is to be incorporated as part of the SWPPP no later than the 31st day of January of the following year (i.e., January 31, 2020 for year 2019). The first SWAR may include less than 12 months of information. The SWAR form is available on the Department's website: www.adeq.state.ar.us .

The Department's SWAR form must be used and the following information must be included in the SWAR:

- 5.2.4.1 Monitoring results obtained from stormwater sampling, unless waived;
- 5.2.4.2 Justification for why samples were not taken, if applicable (explanation of why there was no discharge, adverse weather conditions, etc.);
- 5.2.4.3 Significant findings from the comprehensive site evaluation and site inspections (including visual monitoring of outfalls);
- 5.2.4.4 A summary of any corrective action plans written under Part 3.11.1, including the status of any corrective actions not yet completed at the time of submittal of the SWAR; and
- 5.2.4.5 The SWAR must be signed in accordance with Part 7.8.

The SWAR is not required to be submitted to the Department, except upon request. If requested, the SWAR must be received by the Department within five (5) business days of the request, unless another deadline is specified.

5.2.5 <u>Additional Monitoring by the Permittee</u>. If the permittee monitors any pollutant at any outfall more frequently than required by this permit using test procedures specified in this permit, then the results of this monitoring shall be included in the permittee's SWAR.

PART 6: TOXICITY TESTING

6.1 <u>**Toxicity Testing Requirements.**</u> The determination as to which facilities will be required to perform toxicity testing will be made on a case-by-case basis based on available information and monitoring data. The permittee will be provided written notice by the Department if toxicity testing is required.

6.2 Acute Whole Effluent Toxicity Limits

LETHAL LIMIT 100%

6.2.1 Scope, Frequency and Methodology

- 6.2.1.1 The provisions of this section are applicable to discharges authorized in Parts 1.1 and 6.1 above for whole effluent toxicity.
- 6.2.1.2 The permittee shall test the effluent for toxicity in accordance with the provisions in this section. This testing will determine if an effluent sample adversely affects the survival of the test organisms. The permittee shall submit the results of these tests to the Department for review to the following email address: <u>Water-Permit-Application@adeq.state.ar.us</u>.
- 6.2.1.3 The permittee shall implement all toxicity tests utilizing the test organisms, procedures, and quality assurance requirements specified in this section of the permit and in accordance with the EPA manual, "Methods for Measuring the Acute Toxicity of Effluents and Receiving Waters to Freshwater and Marine Organisms", EPA-821-R-02-012, or the latest update thereof. The permittee shall repeat a test, including the control and 100% effluent dilution, if the procedures and quality assurance requirements defined in the test methods or in this permit are not satisfied. A repeat test shall be conducted within the required reporting period of any test determined to be invalid.
- 6.2.1.4 <u>Test Acceptance</u>. The permittee shall repeat a test, including the control and 100% effluent, if the procedures and quality assurance requirements defined in the test methods or in this permit are not satisfied, including the following additional criteria:
 - 6.2.1.4.1 Each toxicity test control (0% effluent) must have a survival equal to or greater than 90%.
 - 6.2.1.4.2The percent coefficient of variation between replicates shall be 40% or less in the control (0% effluent) for: <u>Daphnia pulex</u> survival test; and Fathead minnow survival test.
 - 6.2.1.4.3 The percent coefficient of variation between replicates shall be 40% or less in the critical dilution (100% effluent), unless significant lethal effects are exhibited for: <u>Daphnia pulex</u> survival test; and Fathead minnow survival test.
 - 6.2.1.4.4 If a test passes, yet the percent coefficient of variation between replicates is greater than 40% in the control (0% effluent) and/or in the critical dilution (100% effluent) for: the survival in the <u>Daphnia pulex</u> survival test or the survival endpoint of the Fathead minnow test, the test is determined to be invalid. A repeat test shall be conducted within the required reporting period of any test determined to be invalid.
 - 6.2.1.4.5 If a test fails, test failure may not be construed or reported as invalid due to a coefficient of variation value of greater than 40%.
- 6.2.1.5 <u>Daphnia pulex</u> acute static renewal 48-hour definitive toxicity test using EPA-821-R-02-012, or the latest update thereof. A minimum of five (5) replicates with eight (8) organisms per replicate must be used in the control and in each effluent dilution of this test.

<u>Pimephales promelas</u> (Fathead minnow) acute static renewal 48-hour definitive toxicity test using EPA-821-R-02-012, or the latest update thereof. A minimum of five (5) replicates with eight (8) organisms per replicate must be used in the control and in each effluent dilution of this test.

The permittee shall conduct the Fathead minnow and the <u>Daphnia pulex</u> toxicity tests at a frequency of once per year.

Permittees that are required to conduct Whole Effluent Toxicity testing must continue to monitor for acute Whole Effluent Toxicity unless testing is no longer required per the provisions of Part 6.2.3.

- 6.2.1.6 The permittee shall use 100% effluent dilution concentration in addition to a control (0% effluent) in each toxicity test. The low-flow effluent concentration (critical dilution) is defined as 100% effluent.
- 6.2.1.7 The conditions of this item are effective beginning with the effective date of the WET limit. When the effluent fails the survival endpoint at the critical dilution, the permittee shall be considered in violation of this permit limit

6.2.2 <u>Required Toxicity Testing Conditions</u>

- 6.2.2.1 <u>Samples:</u> The permittee shall collect grab samples for test initiation and 24-hour renewal in accordance with Section 8 of EPA-821-R-02-012. The permittee must have initiated the toxicity test within 36 hours after the collection of the grab sample. Samples shall be chilled to between 0 and 6 degrees Centigrade during collection, shipping, and/or storage.
- 6.2.2.2 <u>Dilution Water:</u> The synthetic dilution water (control) shall have a pH, hardness and alkalinity similar to that of the receiving water, provided the magnitude of these parameters will not cause toxicity in the synthetic dilution water. Section 7 of EPA-821-R-02-012 provides additional instructions.
- 6.2.2.3 <u>Statistical Interpretation</u>: For the Fathead minnow and the <u>Daphnia pulex</u> survival tests, the statistical analyses used shall be in accordance with the methods for determining Pass/Fail for Single-Concentration Tests as described in the EPA manual, "Methods for Measuring the Acute Toxicity of Effluents and Receiving Waters to Freshwater and Marine Organisms", EPA-821-R-02-012, or the most recent update thereof.

6.2.3 Persistent Lethality

If acute Whole Effluent Toxicity (statistically significant difference between the 100% effluent and the control) is detected in stormwater discharges in tests required to be conducted, the permittee shall review the SWPPP and make appropriate modifications to assist in identifying the source(s) of toxicity and to reduce or eliminate the toxicity of their stormwater discharges. A summary of the review and the resulting modifications shall be documented in the plan.

6.2.4 <u>Reporting</u>

- 6.2.4.1 The permittee shall prepare a full report of the results of all tests conducted pursuant to this Part in accordance with the Report Preparation Section of, "Methods for Measuring the Acute Toxicity of Effluents and Receiving Waters to Freshwater and Marine Organisms", EPA-821-R-02-012, for every valid or invalid toxicity test initiated, whether carried to completion or not. The permittee shall submit full reports, to the Department.
- 6.2.4.2 All test results shall be reported on "Summary Reports" (provided by the Department) and submitted to the following email address: <u>Water-Permit-Application@adeq.state.ar.us</u>

6.2.4.3 The facility may request in writing for testing for acute Whole Effluent Toxicity to be deleted as a requirement <u>after</u> passing two (2) consecutive annual testing periods. The Department will provide a decision in writing. If a facility has fails two (2) testing periods (annually), quarterly testing for Acute Whole Effluent Toxicity will be required until the facility has passed two consecutive quarterly tests. After two consecutive quarterly periods in which tests on both toxicity test species have passed, the facility shall resume annual testing. If, during the first year of quarterly testing a facility fails all four quarterly testing periods for Acute Whole Effluent Toxicity, the facility will be required to increase monitoring or improve BMPs and obtain an Individual permit.

PART 7: STANDARD PERMIT CONDITIONS

- **7.1 Duty to Comply.** The operator must comply with all conditions of this permit. Any permit noncompliance constitutes a violation of the federal Clean Water Act and the Arkansas Water and Air Pollution Control Act and is grounds for: enforcement action; permit termination, revocation and re-issuance, or modification; requiring a permittee to apply for an individual NPDES permit; or denial of a permit renewal application.
- **7.2** Penalties for Violations of Permit Conditions. The Arkansas Water and Air Pollution Control Act (Ark. Code Ann. § 8-4-101 et seq.) provides that any person who violates any provisions of a permit issued under the Act shall be guilty of a misdemeanor and upon conviction thereof shall be subject to imprisonment for not more than one (1) year, or a criminal penalty of not more than twenty five thousand dollars (\$25,000) or by both such fine and imprisonment for each day of such violation. Any person who violates any provision of a permit issued under the Act may also be subject to civil penalty in such amount as the court shall find appropriate, not to exceed ten thousand dollars (\$10,000) for each day of such violation. The fact that any such violation may constitute a misdemeanor shall not be a bar to the maintenance of such civil action.
- **7.3** <u>Continuance of the Expired General Permit</u>. An expired general permit, including no exposure certification, continues in force and effect until a new general permit is issued. If this permit is not re-issued or replaced prior to the expiration date, it will be administratively continued in accordance with the Administrative Procedure Act and remain in force and effect. If permit coverage was granted prior to the expiration date, permit coverage is automatically continued until the earliest of:
 - **7.3.1** Reissuance or replacement of this permit, at which time the operator must comply with the conditions of the new permit to maintain authorization to discharge and, the operator is required to notify the Department of his/her intent to be covered under this permit by the effective date of the renewal permit; or
 - 7.3.2 Submittal of a Notice of Termination; or
 - 7.3.3 Issuance of an individual permit for the facility's discharges; or
 - **7.3.4** A formal permit decision by the Department to not re-issue this general permit, at which time the facility must seek coverage under an individual NPDES permit or other alternate permits.
- 7.4 <u>Need to Halt or Reduce Activity Not a Defense</u>. It shall not be a defense for an operator in an enforcement action that it would have been necessary to halt or reduce the permitted activity in order to maintain compliance with the conditions of this permit.
- 7.5 <u>Duty to Mitigate</u>. The operator shall take all reasonable steps to minimize or prevent any discharge in violation of this permit which has reasonable likelihood of adversely affecting human health or the environment.
- **7.6 Duty to Provide Information.** The operator shall furnish to the Director, an authorized representative of the Director, the EPA, a State or local agency reviewing sediment and erosion plans, grading plans, or stormwater management plans, or in the case of a stormwater discharge associated with industrial activity which discharges through a municipal separate storm sewer system with an NPDES permit, to the municipal operator of the system, within a reasonable time, any information which is requested to determine compliance with this permit.
- 7.7 <u>Other Information</u>. When the operator becomes aware that he or she failed to submit any relevant facts or submitted incorrect information in the Notice of Intent or in any other report to the Director, he or she shall promptly submit such facts or information.

- **7.8** <u>Signatory Requirements</u>. All Notices of Intent, reports, or information submitted to the Director shall be signed and certified as follows:
 - **7.8.1** <u>For a corporation:</u> by a responsible corporate officer. For purposes of this section, a responsible corporate officer means:
 - 7.8.1.1 A president, treasurer, or vice-president of the corporation in charge of a principal business function, or any other person who performs similar policy or decision-making functions for the corporation; or
 - 7.8.1.2 The manager of one or more manufacturing, production, or operating facilities, provided, the manager is authorized to make management decisions which govern the operation of the regulated facility including having the explicit or implicit duty of making major capital investment recommendations, and initiating and directing other comprehensive measures to ensure long term environmental compliance with environmental laws and regulations; the manager can ensure that the necessary systems are established or actions taken to gather complete and accurate information for permit application requirements; and where authority to sign documents has been assigned or delegated to the manager in accordance with corporate procedures.
 - 7.8.2 <u>For a partnership or sole proprietorship</u>: by a general partner or the proprietor, respectively;
 - **7.8.3** For a municipality, State, Federal or other public agency: By either a principal executive or ranking elected official. For purposes of this section, a principal executive officer of a Federal agency includes:
 - 7.8.3.1 The chief executive officer of the agency; or
 - 7.8.3.2 A senior executive officer having responsibility for the overall operations of a principal geographic unit of the agency.
 - **7.8.4** All reports required by the permit and other information requested by the Director shall be signed by a person described above or by a <u>duly authorized representative</u> of that person. A person is a duly authorized representative only if:
 - 7.8.4.1 The authorization is made in writing by a person described above and submitted to the Director;
 - 7.8.4.2 The authorization specifies either an individual or a person having responsibility for the overall operation of the regulated facility or activity, such as the position of plant manager, operator of a well or a well field, superintendent, or position of equivalent responsibility, or position of equivalent responsibility for environmental matters for the company. (A duly authorized representative may thus be either a named individual or any individual occupying a named position); and
 - 7.8.4.3 <u>Changes to authorization</u>. If an authorization under this Part is no longer accurate because a different individual or position has responsibility for the overall operation of the facility, a new authorization satisfying the above requirements must be submitted to the Director prior to or together with any reports, information, or applications to be signed by an authorized representative.
 - **7.8.5** If required by the operator of a small, medium, or large MS4, the permittee shall provide all submissions signed and certified in accordance with the requirements of this section (7.8).

7.9 <u>Certification</u>. Any person signing a document under this section shall make the following certification:

"I certify under penalty of law that this document and all attachments were prepared under my direction or supervision in accordance with a system designed to assure that qualified personnel properly gather and evaluate the information submitted. Based on my inquiry of the person or persons who manage the system, or those persons directly responsible for gathering the information, the information submitted is, to the best of my knowledge and belief, true, accurate, and complete. I am aware that there are significant penalties for submitting false information, including the possibility of fine and imprisonment for knowing violations."

- **7.10** <u>Penalties for Falsification of Reports</u>. The Arkansas Water and Air Pollution Control Act provides that any person who knowingly makes any false statement, representation, or certification in any application, record, report, plan or other document filed or required to be maintained under this permit shall be subject to civil penalties or criminal penalties under the authority of the Arkansas Water and Air Pollution Control Act (Ark. Code Ann. § 8-4-101 et seq.).
- **7.11** <u>Penalties for Tampering</u>. The Arkansas Water and Air Pollution Control act provides that any person who falsifies, tampers with, or knowingly renders inaccurate any monitoring device or method required to be maintained under the Act shall be guilty of a misdemeanor and upon conviction thereof shall be subject to imprisonment for not more than one (1) year or a fine of not more than twenty five thousand dollars (\$25,000) or by both such fine and imprisonment.
- 7.12 <u>Oil and Hazardous Substance Liability</u>. Nothing in this permit shall be construed to preclude the institution of any legal action or relieve the operator from any responsibilities, liabilities, or penalties to which the operator is or may be subject under Section 311 of the Clean Water Act or Section 106 of CERCLA.
- **7.13** <u>Local, State and Federal Laws</u>. Nothing in this permit shall be construed to preclude the institution of any legal action or relieve the permittee from any responsibilities, liabilities, or penalties established pursuant to any applicable local, state, or federal law or regulation.
- **7.14 <u>Property Rights</u>.** The issuance of this permit does not convey any property rights of any sort or any exclusive privileges, nor does it authorize any injury to private property, any invasion of personal rights, or any infringement of Federal, State, or local laws or regulations.
- **7.15** <u>Severability</u>. The provisions of this permit are severable. If any provisions of this permit or the application of any provision of this permit to any circumstance is held invalid, the application of such provisions to other circumstances and the remainder of this permit shall not be affected thereby.
- **7.16** <u>**Transfers.**</u> This permit is not transferable to any person except after notice to the Director. A transfer form must be submitted to the Department as required by this permit.
- 7.17 **Proper Operation and Maintenance.** The operator shall at all times:
 - **7.17.1** Properly operate and maintain all controls (and related appurtenances) which are installed or used by the operator to achieve compliance with the conditions of this permit. This provision requires the operation of backup or auxiliary facilities or similar systems which are installed by an operator only when the operation is necessary to achieve compliance with the conditions of the permit.
 - **7.17.2** Provide an adequate operating staff which is duly qualified to carry out operation, inspection, maintenance, and testing functions required to ensure compliance with the conditions of this permit.

- **7.18 Inspection and Entry.** The operator shall allow the Director, the EPA, or an authorized representative, or, in the case of a facility which discharges to a municipal separate storm sewer, an authorized representative of the municipal operator of the separate sewer system receiving the discharge, upon the presentation of credentials and other documents as may be required by law, to:
 - **7.18.1** Enter upon the operator's premises where a regulated facility or activity is located or conducted, or where records must be kept under the conditions of this permit;
 - **7.18.2** Have access to and copy, at reasonable times, any records that must be kept under the conditions of this permit;
 - 7.18.3 Inspect at reasonable times any facilities or equipment (including monitoring and control equipment).
- 7.19 <u>Permit Actions</u>. This permit coverage may be modified, revoked and reissued, or terminated for cause including, but not limited to, the following:
 - 7.19.1 Violation of any terms or conditions of this permit;
 - 7.19.2 Obtaining this permit by misrepresentation or failure to fully disclose all relevant facts;
 - **7.19.3** A change in any conditions that requires either a temporary or permanent reduction or elimination of the authorized discharge;
 - **7.19.4** A determination that the permitted activity endangers human health or the environment and can only be regulated to acceptable levels by permit modification or termination; or
 - **7.19.5** Failure of the operator to comply with the provisions of Reg. 9 (Fee Regulation). Failure to promptly remit all required fees shall be grounds for the Director to initiate action to terminate this permit under the provisions of 40 CFR 122.64 and 124.5(d), as adopted by reference in Reg. 6, and the provisions of Reg. 8.
- **7.20** <u>**Re-Opener Clause.**</u> In accordance with 40 CFR Part 122.62(a)(2), the permit may be modified, or alternatively, revoked and reissued, if new information is received that was not available at the time of permit issuance that would have justified the application of different permit conditions at the time of permit issuance.
- **7.21** Local Requirements. All dischargers must comply with the lawful requirements of municipalities, counties, drainage districts, and other local agencies regarding any discharges of stormwater to storm drain systems, or other water sources under their jurisdiction, including applicable requirements in municipal stormwater management programs developed to comply with the ADEQ permits. Dischargers must comply with local stormwater management requirements, policies, or guidelines including erosion and sediment control.

7.22 <u>Requiring an Individual NPDES Permit or an Alternative General Permit.</u>

- **7.22.1** At the discretion of the Director, he/she may require any operator covered under this general permit to apply for and obtain an individual NPDES permit for reasons that include but are not limited to the following:
 - 7.22.1.1 The discharger is a significant contributor of pollution;
 - 7.22.1.2 The discharger is not in compliance with the conditions of the general permit;
 - 7.22.1.3 Conditions or standards have changed so that the discharger no longer qualifies for a general permit;
 - 7.22.1.4 Discharges into 303(d) listed stream segments is prohibited if the impairment was caused by any of the pollutants listed in the permit; and
 - 7.22.1.5 If the total maximum daily load (TMDL) requirement is more stringent than this permit then permittee shall apply for an individual permit.
- **7.22.2** The operator must be notified in writing that an application for an individual permit is required. When an individual NPDES permit is issued to an owner or operator otherwise covered under this general permit, the applicability of the general permit to that owner or operator automatically terminates upon the effective date of the individual NPDES permit.

- **7.22.3** Any operator covered by this General Permit may request to be excluded from the coverage by applying for an individual NPDES permit.
- **7.23** <u>Non-compliance Notification.</u> In the event the Permittee is unable to comply with any of the terms and conditions of this permit that could result in the discharge of pollutants in a significant amount, the Permittee shall:
 - **7.23.1** Take immediate action to minimize potential contamination or otherwise stop the noncompliance and correct the problem;
 - 7.23.2 Immediately notify the Department of the failure to comply; and
 - **7.23.3** Submit a detailed written report to the Department within thirty (30) days unless the Department requests an earlier submission.

The report shall contain a description of the noncompliance, including exact dates and times, and if the noncompliance has not been corrected, the anticipated time it is expected to continue; and the steps taken or planned to reduce, eliminate, and prevent reoccurrence of the noncompliance. Compliance with these requirements does not relieve the Permittee from responsibility to maintain continuous compliance with the terms and conditions of this permit or the resulting liability for failure to comply.

PART 8: DEFINITIONS

- **8.1** "<u>ADEQ</u>" or "the <u>Department</u>" is referencing the Arkansas Department of Environmental Quality. The Department is the governing authority for the National Pollutant Discharge Elimination System program in the state of Arkansas.
- 8.2 "Arkansas Pollution Control and Ecology Commission" shall be referred to as APC&EC throughout this permit.
- **8.3** "Best Management Practices (BMPs)" means schedules of activities, prohibitions of practices, maintenance procedures, and other management practices to prevent or reduce the pollution of Waters of the State. BMPs also include treatment requirements, operating procedures, and practices to control plant site runoff, spillage or leaks, sludge or waste disposal, or drainage from raw material storage.
- 8.4 "<u>Coal Pile Runoff</u>" means the rainfall runoff from or through any coal storage area.
- **8.5** "<u>Contaminated</u>" means the presence of or entry into the MS4, Waters of the State, or Waters of the United States of any substance which may be harmful to the public health or the quality of the water.
- **8.6** "<u>Control Measure</u>" as used in this permit, refers to any Best Management Practice or other method used to prevent or reduce the discharge of pollutants to Waters of the State.
- 8.7 "<u>CWA</u>" means the Clean Water Act or the Federal Water Pollution Control Act.
- 8.8 "<u>Director</u>" means the Director, Arkansas Department of Environmental Quality, or a designated representative.
- 8.9 "Discharge" when used without qualification means the "discharge of a pollutant".
- **8.10** "<u>Eligible</u>" qualified for authorization to discharge stormwater under this general permit.
- **8.11** "<u>Excavation dewatering</u>" means removal of **uncontaminated** (e.g. groundwater) that accumulates in an excavation that is being performed for the purpose of construction (e.g., building foundations or installation of equipment below grade). "Excavation dewatering" may include the removal of accumulated stormwater or groundwater. See also, the definition of "Mine dewatering" in Part 8.20.
- 8.12 "Impaired Water" a water body listed in the current, approved Arkansas 303(d) list.
- **8.13** "Industrial materials or activities" include, but are not limited to: material handling equipment or activities; industrial machinery; raw materials; industrial production and processes; and intermediate products, by-products, final products, and waste products.
- **8.14** "<u>Harmful quantity</u>" means the amount of any substance that will cause pollution of waters in the State, waters of the United States, or that will cause lethal or sub-lethal adverse effects on representative, sensitive aquatic monitoring organisms, upon their exposure to samples of any discharge into waters in the State, Waters of the United States, or the MS4.
- **8.15** "<u>Land Application Unit</u>" means an area where wastes are applied onto or incorporated into the soil surface (excluding manure spreading operations) for treatment or disposal.
- **8.16** "Landfill" means an area of land or an excavation in which wastes are placed for permanent disposal, and which is not a land application unit, surface impoundment, injection well, or waste pile.

- 8.17 "Large and Medium Municipal Separate Storm Sewer System" means all municipal separate storm sewer systems that are either:
 - a. Located in an incorporated place with a population of 100,000 or more as determined by the latest Decennial Census by the Bureau of the Census (Appendix G of 40 CFR Part 122.26); or
 - b. Located in the counties listed in Appendix H of 40 CFR 122.26, except municipal separate storm sewers that are located in the incorporated places, townships or towns within such counties; or
 - c. Owned or operated by a municipality other than those described in paragraph (b)(4) (i) or (ii) of 40 CFR 122.26 and that are designated by the Director as part of the large or medium municipal separate storm sewer system due to the interrelationship between the discharges of the designated storm sewer and the discharges from municipal separate storm sewers described under paragraph (b)(4)(i) or (ii) of 40 CFR 122.26.
- **8.18** "<u>Material handling activities</u>" include, but are not limited to: the storage, loading and unloading, transportation, disposal, or conveyance of any raw material, intermediate product, final product or waste product.
- **8.19** "<u>Minimize</u>" means to reduce or eliminate to the extent achievable using control measures (including Best Management Practices) that are technologically available and economically practicable and achievable in light of best industry practice.
- **8.20** "<u>Mine dewatering</u>" means removal of water from areas where surface mining or quarrying activities are being conducted. These mining activities include: a) the surface extraction of clay, bauxite, sand, gravel, soil, shale or other materials for commercial purposes; b) removing the materials over a coal seam, before recovering the coal; c) removing of stone from an open pit or quarry.
- 8.21 "<u>NOI</u>" means Notice of Intent to be covered by this permit.
- 8.22 "<u>NOT</u>" means Notice of Termination.
- **8.23** "<u>Operator</u>" for the purpose of this permit and in the context of stormwater associated with industrial activity, means any person (an individual, association, partnership, corporation, municipality, state or federal agency) who has the primary management and ultimate decision-making responsibility over the operation of a facility or activity. The operator is responsible for ensuring compliance with all applicable environmental regulations and conditions.
- 8.24 "Outfall" means a point source where stormwater leaves the site.
- **8.25** "<u>Permittee</u>" for the purpose of this permit is any entity which has obtained coverage under the Industrial Stormwater General Permit.
- **8.26** "<u>Physically Interconnected</u>" means that one municipal separate storm sewer system is connected to a second municipal separate storm sewer system in such a way that it allows for direct discharges into the second system.
- **8.27** "<u>Point Source</u>" means any discernible, confined, and discrete conveyance, including but not limited to, any pipe, ditch, channel, tunnel, conduit, well, discrete fissure, container, rolling stock, concentrated animal feeding operation, landfill leachate collection system, vessel or other floating craft from which pollutants are or may be discharged. This term does not include return flows from irrigated agriculture or agricultural stormwater runoff.

- 8.28 "<u>Small Municipal Separate Storm Sewer System</u>" means all municipal separate storm sewer systems that are either:
 - a. Owned or operated by the United States, a State, city, town, borough, county, parish, district, association, or other public body (created by or pursuant to State law) having jurisdiction over disposal of sewage, industrial wastes, stormwater, or other wastes, including special districts under State law such as a sewer district, flood control district or drainage district, or similar entity, or an Indian tribe or an authorized Indian tribal organization, or a designated and approved management agency under section 208 of the CWA that discharges to Waters of the United States.
 - b. Not defined as "large" or "medium" municipal separate storm sewer systems pursuant to paragraphs (b)(4) and (b)(7) 40 CFR 122.26, or designated under paragraph (a)(1)(v) of 40 CFR 122.26.
 - c. This term includes systems similar to separate storm sewer systems in municipalities, such as systems at military bases, large hospital or prison complexes, and highways and other thoroughfares. The term does not include separate storm sewers in very discrete areas, such as individual buildings.
- 8.29 "<u>Runoff Coefficient</u>" means the fraction of total rainfall that will appear at the conveyance as runoff.
- **8.30** "Significant Materials" includes, but is not limited to: raw materials; fuels; materials such as solvents, detergents, and plastic pellets; finished materials such as metallic products; raw materials used in food processing or production; hazardous substances designated under Section 101(14) of CERCLA; any chemical the facility is required to report pursuant to Section 313 of Title III of SARA; fertilizers; pesticides; and waste products such as ashes, slag and sludge that have the potential to be released with stormwater discharges.
- **8.31** "<u>Significant Spills</u>" includes, but is not limited to: releases of oil or hazardous substances in excess of reportable quantities under Section 311 of the Clean Water Act (see 40 CFR 110.10 and 40 CFR 117.21) or Section 102 of CERCLA (see 40 CFR 302.4).
- **8.32** "<u>Stormwater</u>" means stormwater runoff, snow melt runoff, and surface runoff and drainage.
- 8.33 "Stormwater Associated with Industrial Activity" means the discharge from any conveyance which is used for collecting and conveying stormwater and which is directly related to manufacturing, processing or raw materials storage areas at an industrial plant. The term does not include discharges from facilities or activities excluded from the NPDES program. For the categories of industries identified in subparagraphs (i) through (xi) of this definition, the term includes, but is not limited to, stormwater discharges from industrial plant yards; immediate access roads and rail lines used or traveled by carriers of raw materials, manufactured products, waste material, or by-products used or created by the facility; material handling sites; refuse sites; sites used for the application or disposal of process waste waters (as defined at 40 CFR 401); sites used for the storage and maintenance of material handling equipment; sites used for residual treatment, storage, or disposal; shipping and receiving areas; manufacturing buildings; storage areas (including tank farms) for raw materials, and intermediate and finished products; and areas where industrial activity has taken place in the past and significant materials remain and are exposed to stormwater. For the purposes of this paragraph, material handling activities include the storage, loading and unloading, transportation, or conveyance of any raw material, intermediate product, finished product, by-product, or waste product. The term excludes areas located on plant lands separate from the plant's industrial activities, such as office buildings and accompanying parking lots as long as the drainage from the excluded areas is not mixed with stormwater drained from the above described, regulated areas. Industrial facilities (including industrial facilities that are Federally. State or municipally owned or operated that meet the description of the facilities listed in paragraphs (i) - (xi)) include those facilities designated under 122.26(a)(1)(v). The following categories of facilities are considered to be engaging in "industrial activity" for purposes of this subsection:

- (i) Facilities subject to stormwater effluent limitations guidelines, new source performance standards, or toxic pollutant effluent standards under 40 CFR Subchapter N (except facilities with toxic pollutant effluent standards which are exempted under category (xi) of this paragraph; "Note that the phrase 'toxic pollutant effluent standards' refers to standards codified at 40 CFR 129 which applies only to manufacturers of 6 specific pesticide products that are defined as toxic pollutants. The phrase does not apply to facilities subject to effluent limitation guidelines for toxics under 40 CFR Subchapter N."
- (ii) Facilities classified as Standard Industrial Classifications 24 (except 2434), 26 (except 265 and 267), 28 (except 283), 29, 311, 32 (except 323), 33, 3441, 373;
- (iii) Facilities classified as Standard Industrial Classifications 10 through 14 (mineral industry) including active or inactive mining operations (except for areas of coal mining operations meeting the definition of a reclamation area under 40 CFR 434.11(l)) and oil and gas exploration, production, processing, or treatment operations, or transmission facilities that discharge stormwater contaminated by contact with or that has come into contact with, any overburden, raw material, intermediate products, finished products, by-products, or waste products located on the site of such operations; inactive mining operations are mining sites that are not being actively mined, but which have an identifiable Operator;
- (iv) Hazardous waste treatment, storage, or disposal facilities, including those that are operating under interim status or a permit under Subtitle C of RCRA;
- Landfills, land application sites, and open dumps that have received any industrial wastes (waste that is received from any of the facilities described under this subsection) including those that are subject to Subtitle D of RCRA;
- (vi) Facilities involved in the recycling of materials, including junkyards, battery reclaimers, salvage yards, and automobile junkyards, including but not limited to those classified as Standard Industrial Classification 5015 and 5093;
- (vii) Steam electric power generating facilities, including coal handling sites;
- (viii) Transportation facilities classified as Standard Industrial Classifications 40, 41, 42 (except 4221-4225), 43, 44, 45 and 5171 which have vehicle maintenance shops, equipment cleaning operations, or airport deicing operations. Only those portions of the facility that are either involved in vehicle maintenance (including vehicle rehabilitation, mechanical repairs, painting, fueling, and lubrication), equipment cleaning operations, airport deicing operations, or which are otherwise identified under paragraphs (i) -(vii) or (ix) (xi) of this subsection are associated with industrial activity;
- (ix) Treatment works treating domestic sewage or any other sewage sludge or wastewater treatment device or system, used in the storage, treatment, recycling, and reclamation of municipal or domestic sewage, including land dedicated to the disposal of sewage sludge that are located within the confines of the facility, with a design flow of 1.0 MGD or more, or required to have an approved pretreatment program under 40 CFR 403. Not included are farm lands, domestic gardens, or lands used for sludge management where sludge is beneficially reused and which are not physically located in the confines of the facility, or areas that are in compliance with 40 CFR 405.
- (x) Construction activity including clearing, grading and excavation, except operations that result in the disturbance of less than five acres of total land area. Construction activity also includes the disturbance of less than five acres of total land area that is a part of a larger common plan of development or sale if the larger common plan will ultimately disturb five acres or more;

NOTE: See exclusion under Part 1.8.2.

(xi) Facilities under Standard Industrial Classifications 20, 21, 22, 23, 2434, 25, 265, 267, 27, 283, 285, 30, 31 (except 311), 323, 34 (except 3441), 35, 36, 37 (except 373), 38, 39, 4221-4225.

- **8.34** "<u>Stormwater Pollution Prevention Plan (SWPPP or SWP3)</u>" a plan that includes site map(s), an identification of facility activities that could cause pollutants in the stormwater, and a description of measures or practices to control these pollutants (BMPs).
- **8.35** "<u>Total Maximum Daily Load</u>" or "<u>TMDL</u>" the sum of the individual wasteload allocations (WLAs) for point sources and load allocations (LAs) for non-point sources and natural background. If receiving water has only one point source discharger, the TMDL is the sum of that point source WLA plus the LAs for any non-point sources of pollution and natural background sources, tributaries, or adjacent segments. TMDLs can be expressed in terms of either mass per time, toxicity, or other appropriate measure.
- **8.36** "<u>Uncontaminated</u>" means that the water will not exceed the water quality standards as set forth in Reg. 2; also not containing a harmful quantity of any substance.
- **8.37** "<u>Urbanized Area</u>" means the areas of urban population density delineated by the Bureau of the Census for statistical purposes and generally consisting of the land area comprising one or more central place(s) and the adjacent densely settled surrounding area that together have a residential population of at least 50,000 and an overall population density of at least 1,000 people per square mile as determined by the latest Decennial Census by the Bureau of Census.
- **8.38** "<u>Waste Pile</u>" means any non-containerized accumulation of solid, non-flowing waste that is used for treatment or storage.
- **8.39** "<u>10-year, 24-hour Precipitation Event</u>" means the maximum 24-hour precipitation event with a probable reoccurrence interval of once in 10 years. This information is available in "Weather Bureau Technical Paper No. 40", May 1961 and "NOAA Atlas 2", 1973 for the 11 Western States, and may be obtained from the National Climatic Center of the Environmental Data Service, National Oceanic and Atmospheric Administration, U. S. Department of Commerce.

Appendix B

Notice of Intent

for Stormwater Discharges Associated with Industrial Activities



Recertification Notice of Intent (NOI) Industrial Stormwater General Permit ARR000000

You must complete, certify, and sign this Recertification Notice of Intent (NOI) form and return it to the Department in order to continue permit coverage under the General Permit ARR000000. You must submit this form no later June 30, 2019. Please keep a copy of this form for your records once completed and signed.

Permit Tracking Number: ARR00B887 AFIN: 58-00272 Permittee Name: JW Aluminum Company

If any changes or additions need to be made to the information shown below, please update the new information in the corrections section below and/or attach documentation.

	Current Information in ADEO's Database	Corrections/Additions, If Needed
Facility Name:	J.W. Aluminum	
Facility Physical Address:	777 Tyler Road	
	Russellville, AR 72802	
Industrial Sector:	F3	and the second
Facility Contact:	-Randy Tindell	Robert Getsinger
Facility Contact Email:	randytindell(a;jwaluminum.com	Colobicgetsinger@ Jwaluminum.com
Responsible Official:	James Haygood	Mike Whitten
Responsible Official Email:		Mille whittene JuAluminum com
Cognizant Official:	Randy Tindell	Robert Getsinger
Cognizant Official Email:	randytindell(gjwaluminum.com	Cobbie getsinger@Jwaluninum.com
Are there any changes to the	outfalls at this facility? Yes* or	6 6
*If yes, please attach a site r	map and the coordinates of all outfalls at the facil	ity.
Are mailing and invoice add	resses the same?	
Yes or No**	**If "No," please provide invoice address:	******

Additional Comments:

"I certify under penalty of law that this document and all attachments were prepared under my direction or supervision in accordance with a system designed to assure that qualified personnel properly gather and evaluate the information submitted. Based on my inquiry of the person or persons who manage the system, or those persons directly responsible for gathering the information, the information submitted is, to the best of my knowledge and belief, true, accurate, and complete. I am aware that there are significant penalties for submitting false information, including the possibility of fine and imprisonment for knowing violations."

I certify that I have read and will comply with all the requirements of the Industrial Stormwater General Permit ARR000000.

Responsible Official Name: Mike Whitten
Responsible Official Title: <u>RSU Plant Manager</u>
Responsible Official Signature:
Date: 5-24-19

Return the NOI form to the address below or send it electronically to: water-permit-application@adeq.state.ar.us Office of Water Quality, General Permits Section

Office of Water Quality, General Permits Section Arkansas Department of Environmental Quality 5301 Northshore Drive North Little Rock, AR 72118-5317 **Appendix C**

ADEQ Coverage Certification Letter





NOTICE OF COVERAGE (NOC) INDUSTRIAL STORMWATER GENERAL PERMIT ARR000000

Attn: Mike Whitten, RSV Plant Manager JW Aluminum Company 777 Tyler Road Russellville, AR 72802

The Recertification Notice of Intent (NOI) for coverage under the renewal Industrial Stormwater General Permit (effective July 1, 2019) was received on May 29, 2019, with additional information received by November 5, 2019, and has been reviewed. The facility will continue coverage under the previously assigned permit tracking number and AFIN noted below. Any permit-related correspondence must include these numbers. This NOC is issued in reliance upon the statements and representations made in the submittal for the following facility:

Permittee (Legal Name):	JW Aluminum Company
Facility Name:	J.W. Aluminum
Permit Tracking No.:	ARR00B887
AFIN:	58-00272
Industrial Sector:	F3
Facility Address:	777 Tyler Road, Russellville, AR 72802 in Pope County
Facility Coordinates:	Latitude: 35° 15' 53" N; Longitude 93° 5' 6" W

The Department has no responsibility for adequacy or proper function of the Best Management Practices (BMPs) implemented under the terms of this permit. Compliance with all conditions and limitations of the renewal general permit is required. Please be advised that the renewal permit contains monitoring requirements. Under the renewal general permit, you must keep the Stormwater Annual Report (SWAR) Form at the facility (submittal to the Department is not required) and make it available to ADEQ staff upon request. The renewal general permit and Stormwater Annual Report Form to be used effective July 1, 2019 are available on the Department's website at the address below:

https://www.adeq.state.ar.us/water/permits/npdes/stormwater/

Discharges allowed by the permit shall only occur at the following outfalls:

Outfall 001: Latitude 35° 15' 59" N, Longitude 93° 5' 6" W

Expiration Date:

June 30, 2024

Bryan Leamans_

11/13/2019

Issue Date

Bryan Leamons, P.E. Senior Operations Manager Office of Water Quality

ARKANSAS DEPARTMENT OF ENVIRONMENTAL QUALITY 5301 NORTHSHORE DRIVE / NORTH LITTLE ROCK / ARKANSAS 72118-5317 TELEPHONE 501-682-0744 / FAX 501-682-0880 / www.adeq.state.ar.us

AUTHORIZATION TO DISCHARGE STORMWATER UNDER THE NATIONAL POLLUTANT DISCHARGE ELIMINATION SYSTEM AND THE ARKANSAS WATER AND AIR POLLUTION CONTROL ACT

In accordance with the provisions of the Arkansas Water and Air Pollution Control Act (Ark. Code Ann. § 8-4-101 et seq.), and the Clean Water Act (33 § U.S.C. 1251 et seq.),

Facilities Discharging Stormwater Associated With Industrial Activity

are authorized to discharge to all receiving waters except as stated in Part 1.8 (Limitations on Coverage) in accordance with eligibility requirements, Notice of Intent (NOI) requirements, Stormwater Pollution Prevention Plan (SWPPP) requirements, effluent limitations, monitoring requirements, and other conditions set forth in this permit.

For facilities that are eligible for coverage under this Stormwater Industrial General Permit (IGP), the Department sends a Notice of Coverage (NOC) with tracking permit number starting with ARR00 to the facility. The NOC includes the Department's determination that a facility is covered under this permit, and may specify alternate requirements outlined in the permit.

Effective Date:

07/01/2019

Expiration Date:

06/30/2024

Caleb J. Osborne Associate Director Office of Water Quality Arkansas Department of Environmental Quality

1.6.18 Issuance Date

Appendix D

Employee Training Record

	Training/Meeting Record					
TRAINER/	TRAINER/MEETING HOST:					
TRAINING	TRAINING/MEETING SUBJECT:					
DATE:	E: TIME: LOCATION:					
			PARTICIPANTS			
		NAME	POSITION TITLE	SIGNATURE		
1						
2						
3						
4						
5						
6						
7						
8						
9						
10						
11						
12						
13						
14						
15						
16						
17						
18						
19						
20						



Appendix E				
NON-STORM WATER DISCHARGE ASSESSMENT				

NON-STORM WATER DISCHARGE ASSESSMENT		COMPLETED BY: TITLE: DATE:			
Date of Test or Evaluation	Outfall Directly Observed During the Test (identify as indicated on the site map)	Method Used to Evaluate Discharge	Describe Types of Non- Storm Water Discharge(s) Identified	Identify Potential Significant Sources	Control Measures Used to Eliminate Non-Stormwater Discharge(s)



Appendix F

Visual Site Inspection Form

(Perform once per quarter during a rainfall event and fill out a separate form for each outfall)

The visual assessment must be conducted:

- of a sample in a clean, clear glass or plastic container and examined in a well-lit area.
- on samples collected within the first 30 minutes of an actual discharge from a storm event. If
 it is not possible to collect the sample within the first 30 minutes of discharge, the sample
 must be collected as soon as practicable after the first 30 minutes, and you must document
 why it was not possible to take samples within the first 30 minutes.
- for storm events, on discharges that occur at least 72 hours (three 24-hour days) from the previous discharge.

General Information						
Facility Name						
Date of Inspection			S	tart/End Time		
Sample location (circle on	e)					
Inspector's Name(s)						
Inspector's Title(s)						
Inspector's Contact Information						
Inspector's Signature						
Quarter / Year:	Date Collec	/ Time cted:			Date / Time Examined:	
Rainfall Amount:	Qualit Storm		Yes I	No		

Parameter	Parameter Description	Parameter Characteristics	
1. Color	Does the storm water appear to have any color? Yes No (Clear)	If Yes, describe: <i>Yellow, Brown, Red, Gray, Other</i> :	
2. Clarity	Is the storm water clear? Yes No	If not clear, which of the following best describes the clarity of the storm water? <i>Suspended Solids, Milky/Cloudy, Opaque, Other:</i>	
3. Oil Sheen	Can you see a rainbow effect or sheen on the water surface? Yes No	Which best describes the sheen? <i>Rainbow sheen, Floating oil globules, Other:</i>	

JW Aluminum RSV SWPPP April 2023

4. Odor	Does the sample have an odor? Yes No	If Yes, describe: <i>Chemical, Musty, Rotten Eggs, Sewage, Sour Milk, Oil/Petroleum, Other:</i>
5. Floating Solids	Is there anything on the surface of the sample? Yes No	If Yes, describe: <i>Suds, Oily, Film, Garbage, Sewage, Water Fowl Excrement, Other:</i>
6. Suspended Solids	Is there anything suspended in the sample? Yes No	Describe:

Wait 30 minutes						
7. Settled Solids	Is there something settled on the bottom of the sample? Yes No	Describe: (wait 30 mins after collection, note type, size and material)				
8. Foam	Is there foam or material forming on the top of the sample surface? Yes No	Describe: (shake bottle gently, is there foam?)				

Detail any concerns, corrective actions taken, and any other indicators of pollution present in the sample. This should include the identified source if there are visible indicators present in the sample.

Instructions for Completing the Quarterly Visual Monitoring Form

To provide the best estimate of rainfall, use a rain gage. Take a grab sample in a clear container. Evaluate the sample in a well-lit area for the following parameters:

- **A. Color:** Record the best description of the sample color in the appropriate space on the form. Color may indicate inappropriate discharge.
- **B. Clarity**: This parameter refers to the degree of cloudiness present in the sample. It is *usually* an indication of fewer pollutants in the water if the sample is clear or transparent. If the clarity has changed since the last sample, identify what might have caused this to happen.
 - 1. **Clear**-Sample does not filter out any light; can be seen through regardless of color.
 - 2. **Cloudy**-Sample filters out some light; not clear but objects can still be identified when looking through the sample.
 - 3. **Very Cloudy**-Sample filters out most light; objects are indiscernible when looking through the sample.
 - 4. **Opaque**-Sample does not allow any light to pass through; objects cannot be seen when looking through the sample.
- **C. Oil Sheen:** Record whether or not an oil sheen is present. If a film of iridescent color is noted on the surface of the sample or a rainbow effect appears to be floating on the surface of the water, this usually indicates oil is present.
- **D. Odor:** If sample has no odor other than natural rainwater or snowmelt, write "NO" on the visual monitoring form. Note the presence of any of the following odors if detected: gasoline, diesel, oil, solvents (WD-40, other petroleum products, etc.), garbage, fishy, sweet/sugary, any other unusual odors not normally present in clean runoff from the area sampled.
- **E. Floating Solids:** A contaminated flow may contain floatable solids or liquids. Identifying floatables can aid in finding the source of the contamination. Examples of floatables are spoiled food products, oils, plant parts, solvents, sawdust, foams and fuel. Give a general description of the type of floating solids present (wood chips, leaf debris, algae, etc.) in the general comments section for each sample. Identify amount of floating solids as described below.
 - 1. **High**-More than 20% of the surface of the sample is covered with floating solids.
 - 2. **Moderate**-Less than 20% of the surface of the sample is covered with floating solids.
 - 3. **Slight**-Only a few floating particles observed on the surface of the sample.
 - 4. **None**-No floating solids present on the surface of the sample.
- **F. Suspended solids:** Record whether or not settled solids were present in the sample. Suspended solids will be suspended within the column of water and may contribute to changes in water color or clarity. Cracked or deteriorated concrete or peeling surface paint at an outfall usually indicates the presence of severely contaminated discharges. Contaminants causing this type of

damage are usually very acidic or basic.

-----WAIT 30 MINUTES ------

- **G. Settled Solids:** After 30 minutes has passed, give a general description of the type of settled solids present (sand, decayed plant matter, rust particles etc.) in the general comments section for each sample.
- **H. Foam:** After completing #7, shake the bottle *gently.* Record foam results on the form as they most closely match one of the descriptions listed below.
 - 1. **None**-Most bubbles break down within ten (10) seconds of shaking; only a few large bubbles persist longer than ten (10) seconds.
 - 2. **Moderate**-Many small bubbles are present but these bubbles persist for less than two (minutes) after shaking.
 - 3. **High**-Many small bubbles are present and they persist longer than two (2) minutes after shaking.

Appendix G

Comprehensive Site Compliance Evaluation Form

(to be completed annually)

General Information					
Facility Name					
Date of Inspection		Start/E	End Time		
Inspector's Name(s)					
Inspector's Title(s)					
Inspector's Contact Information					
Inspector's Qualifications					
	Weather	r Informa	ation		
Weather at time of this inspection?					
□ Clear □Cloudy □ Rain	Sleet	🗆 Fog	□ Snow	High Winds	
□ Other:		Ter	mperature:		
Storn	nwater Dis	scharge 1	Informatio	n	
Have any previously unidentified dis	charges of	pollutants	occurred si	nce the last inspection?	□Yes
If yes, describe:					
Are there any discharges occurring a	at the time	of inspect	ion? 🛛 Yes	□No	
If yes, describe:					
Flow dissipation measures to prevent scouring? Yes No					
If yes, describe:					

JW Aluminum RSV SWPPP April 2023

Activities exposed to stormwater:

Activity	Response	Controls Adequate (appropriate, effective, and operating)?	Corrective Action Needed/Notes
Industrial materials, residue, or trash that may have or could come into contact with storm water?	□Yes □No □ N/A	□Yes □No	
Leaks or spills from industrial equipment, drums, tanks, and other containers?	□Yes □No □ N/A	□Yes □No	
Offsite tracking of industrial or waste materials or sediment where vehicles enter or exit the site?	□Yes □No □ N/A	□Yes □No	
Tracking or blowing of raw, final, or waste materials from areas of no exposure to exposed areas?	□Yes □No □ N/A	□Yes □No	
Evidence of, or the potential for, pollutants entering the drainage system?	□Yes □No □ N/A	□Yes □No	
Evidence of pollutants discharging to receiving waters and the condition of and around the outfall/ditch, including flow?	□Yes □No □ N/A	□Yes □No	

JW Aluminum RSV SWPPP April 2023

New Materials, Discharge, or Activities

Describe below any newly exposed materials, discharges, or activities since last year's inspection. Be sure that these materials are accurately noted in the SWPPP.

Materials, Discharges, Activities	Date exposed

Non-Compliance

Describe any incidents of non-compliance observed and not described above:

Additional Control Measures or Modifications to the SWPPP Needed

Describe any additional control measures or modifications to the SWPP needed to comply with the permit requirements:

Notes

Use this space for any additional notes or observations from the inspection:

CERTIFICATION STATEMENT

"I certify under penalty of law that this document and all attachments were prepared under my direction or supervision in accordance with a system designed to assure that qualified personnel properly gathered and evaluated the information submitted. Based on my inquiry of the person or persons who manage the system, or those persons directly responsible for gathering the information, the information submitted is, to the best of my knowledge and belief, true, accurate, and complete. I am aware that there are significant penalties for submitting false information, including the possibility of fine and imprisonment for knowing violations."

Print name and title: Kole Gray, Plant Manager	
Signature:	Date:

Appendix H Stormwater Annual Report Form



ARKANSAS DEPARTMENT OF ENVIRONMENTAL OUALITY STORMWATER ANNUAL REPORT (SWAR) FORM

SWAR APPENDIX ATTACHED?* X YES NO

PERMIT NUMBER: ARR00 B887 INDUSTRIAL SECTOR: F3 AFIN: 58-00272 **REPORTING YEAR: 2019** PERMITTEE NAME: Mike Witten FACILITY NAME: JW Aluminum Company PHYSICAL ADDRESS: 777 Tyler Road CITY: Russellville **QUALITY OR CONCENTRATION** UNITS PARAMETER **BENCHMARK VALUE OUTFALL NUMBER BENCHMARK EXCEEDED?** Total Suspended Solids (TSS) 21 001 XNO 100 mg/L YES** 001 6.0-9.0 7.4 S.U. YES** XNO

**If a benchmark is exceeded, a corrective action plan summary is required

STORM EVENT DETAILS			COMMENTS:
DATE OF SAMPLED STORM EVENT	9/24/19		
ESTIMATE OF RAINFALL	1.67	INCHES	
TIME SINCE LAST MEASURABLE EVENT	4	DAYS	

SIGNIFICANT FINDINGS FROM EVALUATION OR INSPECTIONS:

рH

CORRECTIVE ACTION PLAN SUMMARY, INCLUDING STATUS OF ANY CORRECTIVE ACTIONS NOT YET COMPLETED:

*If additional room is needed or additional parameters were monitored, attach SWAR Appendix, found on ADEQ website: www.adeq.state.ar.us

I CERTIFY UNDER PENALTY OF LAW THAT I HAVE PERSONALLY EXAMINED AND AM FAMILIAR WITH THE INFORMATION SUBMITTED HEREIN; AND BASED ON MY INQUIRY OF THOSE INDIVIDUALS IMMEDIATELY RESPONSIBLE FOR OBTAINING THE INFORMATION, I BELIEVE THE SUBMITTED INFORMATION IS TRUE, ACCURATE AND COMPLETE. I AM AWARE THAT THERE ARE SIGNIFICANT PENALTIES FOR SUBMITTING FALSE INFORMATION, INCLUDING THE POSSIBILITY OF FINE AND IMPRISONMENT

SIGNATURE & DATE

nike Whitten - Plant Manager

PRINTED NAME & TITLE OF OFFICIAL

ARKANSAS DEPARTMENT OF ENVIRONMENTAL QUALITY 5301 NORTHSHORE DRIVE / NORTH LITTLE ROCK / ARKANSAS 72118-5317 / TELEPHONE 501-682-0744 / FAX 501-682-0880 www.adea.state.ar.us

ARKANSAS DEPARTMENT OF ENVIRONMENTAL QUALITY **SWAR APPENDIX**

NOTE: THIS FORM CAN ONLY BE USED AS AN ATTACHMENT TO THE SWAR FORM, NOT AS THE SOLE REPORTING FORM

PERMIT NUMBER:	ARR00 B887	AFIN:	58-00272	INDUST
----------------	-------------------	-------	----------	--------

STRIAL SECTOR: F3

REPORTING YEAR: 2019

	BENCHMARK	QUALITY OR		OUTFALL	BENCHN	AARK	
PARAMETER	VALUE	CONCENTRATION	UNITS	NUMBER	EXCEE	DED?	**If
Copper	0.0756	<0.01	mg/L	001	YES**	XNO	corr
Zinc	0.684	0.021	mg/L	001	YES**	XNO	is re
					YES**	NO	
					YES**	NO	
					YES**	NO	
					YES**	NO	
					YES**	NO	
					YES**	NO	
					YES**	NO	
					YES**	NO	
					YES**	NO	
					YES**	NO	
					YES**	NO	
					YES**	NO	
					YES**	NO	

f a benchmark is exceeded, a

rective action plan summary equired

STORM EVENT DETAILS			COMMENTS:
DATE OF SAMPLED STORM EVENT	9/24/19		
ESTIMATE OF RAINFALL	1.67	INCHES	
TIME SINCE LAST MEASURABLE EVENT	4	DAYS	

SIGNIFICANT FINDINGS FROM EVALUATION OR INSPECTIONS:

CORRECTIVE ACTION PLAN SUMMARY, INCLUDING STATUS OF ANY CORRECTIVE ACTIONS NOT YET COMPLETED:

If additional room is needed or additional parameters were monitored, attach additional copies of the SWAR Appendix

ARKANSAS DEPARTMENT OF ENVIRONMENTAL QUALITY STORMWATER ANNUAL REPORT (SWAR) FORM

SWAR APPENDIX ATTACHED?* X YES NO

2021

XNO

YES**

PERMIT NUMBER: ARR00 B887 **REPORTING YEAR:** AFIN: 58-00272 INDUSTRIAL SECTOR: F3 PERMITTEE NAME: Kole Gray FACILITY NAME: JW Aluminum Company PHYSICAL ADDRESS: 777 Tyler Road CITY: Russellville **QUALITY OR CONCENTRATION** UNITS PARAMETER **BENCHMARK VALUE OUTFALL NUMBER BENCHMARK EXCEEDED?** Total Suspended Solids (TSS) 001 XNO 100 35 mg/L YES**

**If a benchmark is exceeded, a corrective action plan summary is required

001

S.U.

STORM EVENT DETAILS			COMMENTS:
DATE OF SAMPLED STORM EVENT	6/21/21		
ESTIMATE OF RAINFALL	1.15	INCHES	
TIME SINCE LAST MEASURABLE EVENT	14	DAYS	

SIGNIFICANT FINDINGS FROM EVALUATION OR INSPECTIONS:

рH

6.0-9.0

CORRECTIVE ACTION PLAN SUMMARY, INCLUDING STATUS OF ANY CORRECTIVE ACTIONS NOT YET COMPLETED:

7.0

*If additional room is needed or additional parameters were monitored, attach SWAR Appendix, found on ADEQ website: www.adeq.state.ar.us

I CERTIFY UNDER PENALTY OF LAW THAT I HAVE PERSONALLY EXAMINED AND AM FAMILIAR WITH THE INFORMATION SUBMITTED HEREIN; AND BASED ON MY INQUIRY OF THOSE INDIVIDUALS IMMEDIATELY RESPONSIBLE FOR OBTAINING THE INFORMATION, I BELIEVE THE SUBMITTED INFORMATION IS TRUE, ACCURATE AND COMPLETE. I AM AWARE THAT THERE ARE SIGNIFICANT PENALTIES FOR SUBMITTING FALSE INFORMATION, INCLUDING THE POSSIBILITY OF FINE AND IMPRISONMENT.

SIGNATURE & DATE

PRINTED NAME & TITLE OF OFFICIAL

ARKANSAS DEPARTMENT OF ENVIRONMENTAL QUALITY 5301 NORTHSHORE DRIVE / NORTH LITTLE ROCK / ARKANSAS 72118-5317 / TELEPHONE 501-682-0744 / FAX 501-682-0880 www.adea.state.ar.us

ARKANSAS DEPARTMENT OF ENVIRONMENTAL QUALITY SWAR APPENDIX

NOTE: THIS FORM CAN ONLY BE USED AS AN ATTACHMENT TO THE SWAR FORM, NOT AS THE SOLE REPORTING FORM

 PERMIT NUMBER:
 ARR00 B887
 AFIN:
 58-00272

INDUSTRIAL SECTOR: F3

REPORTING YEAR: 2021

	BENCHMARK	QUALITY OR		OUTFALL	BENCHMA	RK
PARAMETER	VALUE	CONCENTRATION	UNITS	NUMBER	EXCEEDED ?	
Copper	0.0756	<0.01	mg/L	001	YES**	(NO (
Zinc	0.684	0.010	mg/L	001	YES**	(NO i
					YES**	NO
					YES**	NO
					YES**	NO
					YES**	NO
					YES**	NO
					YES**	NO
					YES**	NO
					YES**	NO
					YES**	NO
					YES**	NO
					YES**	NO
					YES**	NO
					YES**	NO

**If a benchmark is exceeded, a

corrective action plan summary is required

STORM EVENT DETAILS			COMMENTS:
DATE OF SAMPLED STORM EVENT	6/21/21		
ESTIMATE OF RAINFALL	1.15	INCHES	
TIME SINCE LAST MEASURABLE EVENT	14	DAYS	

SIGNIFICANT FINDINGS FROM EVALUATION OR INSPECTIONS:

CORRECTIVE ACTION PLAN SUMMARY, INCLUDING STATUS OF ANY CORRECTIVE ACTIONS NOT YET COMPLETED:

If additional room is needed or additional parameters were monitored, attach additional copies of the SWAR Appendix

ARKANSAS DEPARTMENT OF ENVIRONMENTAL QUALITY STORMWATER ANNUAL REPORT (SWAR) FORM

SWAR APPENDIX ATTACHED?*

XYES NO

2020

PERMIT NUMBER: ARR00	B887 AFIN: 58-002	INDUSTR	IAL SECT	$OR: \underline{+3} REPOR$	TING YEAR: 2020
PERMITTEE NAME: Mike	Whitten	FACILI	TY NAME	: JW Aluminum Company	
PHYSICAL ADDRESS: 777 T	yler Road		CITY	: Russellville	
		QUALITY OR			
PARAMETER	BENCHMARK VALUE	CONCENTRATION	UNITS	OUTFALL NUMBER	BENCHMARK EXCEEDED?
Total Suspended Solids (TSS)	100	<10	mg/L	001	YES** XNO
pHq	6.0-9.0	7.2	S.U.	001	YES** XNO

**If a benchmark is exceeded, a corrective action plan summary is required

STORM EVENT DETAILS			COMMENTS:
DATE OF SAMPLED STORM EVENT	6/3/20		
ESTIMATE OF RAINFALL	1.13	INCHES	
TIME SINCE LAST MEASURABLE EVENT	6	DAYS	

SIGNIFICANT FINDINGS FROM EVALUATION OR INSPECTIONS:

CORRECTIVE ACTION PLAN SUMMARY, INCLUDING STATUS OF ANY CORRECTIVE ACTIONS NOT YET COMPLETED:

*If additional room is needed or additional parameters were monitored, attach SWAR Appendix, found on ADEQ website: www.adeq.state.ar.us

I CERTIFY UNDER PENALTY OF LAW THAT I HAVE PERSONALLY EXAMINED AND AM FAMILIAR WITH THE INFORMATION SUBMITTED HEREIN; AND BASED ON MY INQUIRY OF THOSE INDIVIDUALS IMMEDIATELY RESPONSIBLE FOR OBTAINING THE INFORMATION, I BELIEVE THE SUBMITTED INFORMATION IS TRUE, ACCURATE AND COMPLETE. I AM AWARE THAT THERE ARE SIGNIFICANT PENALTIES FOR SUBMITTING FALSE INFORMATION, INCLUDING THE POSSIBILITY OF FINE AND IMPRISONMENT.

SIGNATURE & DATE

PRINTED NAME & TITLE OF OFFICIAL

ARKANSAS DEPARTMENT OF ENVIRONMENTAL QUALITY 5301 NORTHSHORE DRIVE / NORTH LITTLE ROCK / ARKANSAS 72118-5317 / TELEPHONE 501-682-0744 / FAX 501-682-0880 www.adeq.state.ar.us

ARKANSAS DEPARTMENT OF ENVIRONMENTAL QUALITY SWAR APPENDIX

NOTE: THIS FORM CAN ONLY BE USED AS AN ATTACHMENT TO THE SWAR FORM, NOT AS THE SOLE REPORTING FORM

PERMIT NUMBER:	ARR00 B887	AFIN: 58-00272	INDUSTRIAL SECTOR:	F3
----------------	------------	----------------	--------------------	----

REPORTING YEAR: 2020

	BENCHMARK	QUALITY OR		OUTFALL	BENCHM	IARK	
PARAMETER	VALUE	CONCENTRATION	UNITS	NUMBER	EXCEEI	DED?	*:
Copper	0.0756	0.00080	mg/L	001	YES**	XNO	C
Zinc	0.684	<0.01	mg/L	001	YES**	XNO	is
					YES**	NO	
					YES**	NO	
					YES**	NO	
					YES**	NO	
					YES**	NO	
					YES**	NO	
					YES**	NO	
					YES**	NO	
					YES**	NO	
					YES**	NO	
					YES**	NO	
					YES**	NO	
					YES**	NO	

****If a benchmark is exceeded, a**

corrective action plan summary is required

STORM EVENT D	ETAILS		COMMENTS:
DATE OF SAMPLED STORM EVENT	6/3/20		
ESTIMATE OF RAINFALL	1.13	INCHES	
TIME SINCE LAST MEASURABLE EVENT	6	DAYS	

SIGNIFICANT FINDINGS FROM EVALUATION OR INSPECTIONS:

CORRECTIVE ACTION PLAN SUMMARY, INCLUDING STATUS OF ANY CORRECTIVE ACTIONS NOT YET COMPLETED:

If additional room is needed or additional parameters were monitored, attach additional copies of the SWAR Appendix

ARKANSAS DEPARTMENT OF ENVIRONMENTAL QUALITY	*If additional room is needed or additional parameters were monitored, attach SWAR Appendix, found on ADEQ website: www.adeq.state.ar.us I CERTIFY UNDER PENALTY OF LAW THAT I HAVE PERSONALLY EXAMINED AND AM FAMILIAR WITH THE INFORMATION SUBMITTED HEREIN; AND BASED ON MY INQUIRY OF THOSE INDIVIDUALS IMMEDIATELY RESPONSIBLE FOR OBTAINING THE INFORMATION, I BELIEVE THE SUBMITTED INFORMATION IS TRUE, ACCURATE AND COMPLETE. I AM AWARE THAT THERE ARE SIGNIFICANT PENALTIES FOR SUBMITTING FALSE INFORMATION, INCLUDING THE POSSIBILITY OF FINE AND IMPRISONMENT. SIGNATURE & DATE SIGNATURE & DATE	CORRECTIVE ACTION PLAN SUMMARY, INCLUDING STATUS OF ANY CORRECTIVE ACTIONS NOT YET COMPLETED:	SIGNIFICANT FINDINGS FROM EVALUATION OR INSPECTIONS:		ESTIMATE OF RAINFALL 1.54 INCHES	DATE OF SAMPLED STORM EVENT 12/8/22	STORM EVENT DETAILS	И**	pH 6.0-9.0 7.2	Total Suspended Solids (TSS) 100 <10	PARAMETER BENCHMARK VALUE QUALITY OR CONCENTRATION	PHYSICAL ADDRESS: 777 Tyler Road	PERMITTEE NAME: Kole Gray FACII	PERMIT NUMBER: ARR00 B887 AFIN: 58-00272 INDUST	ARKANSAS DEPARTMENT OF ENVIRONMENTAL QUALITY STORMWATER ANNUAL REPORT (SWAR) FORM
RONMENTAL QUALITY	A SWAR Appendix, found on ADEQ website: www.adeq.state.ar.us INED AND AM FAMILIAR WITH THE INFORMATION SUBMITTED DIATELY RESPONSIBLE FOR OBTAINING THE INFORMATION, I PLETE. I AM AWARE THAT THERE ARE SIGNIFICANT PENALTIES FINE AND IMPRISONMENT.	RECTIVE ACTIONS NOT YET COMPLETED:		S	IES		COMMENTS:	**If a benchmark is exceeded, a corrective action plan summary is required	S.U. 001 [YES** XNO	mg/L 001	UNITS OUTFALL NUMBER BENCHMARK EXCEEDED?	CITY: Russellville	FACILITY NAME: JW Aluminum Company	INDUSTRIAL SECTOR: F3 REPORTING YEAR: 2022	SWAR APPENDIX ATTACHED?*

5301 NORTHSHORE DRIVE / NORTH LITTLE ROCK / ARKANSAS 72118-5317 / TELEPHONE 501-682-0744 / FAX 501-682-0880 www.adeq.state.ar.us

PERMIT NUMBER: ARR00 8897 AFIN: 58.00272 INJUSTRIAL SECTOR: TEPORTING YEAR: DUTE PARAMETER BENCHMARK QUALITY OR CONTEALL BENCHMARK CONCENTRATION NUMTS NUMBER EXCEMPARI Copper 0.0756 CONCENTRATION UNITS NUMBER EXCEMPED? No Stationary Copper 0.0584 0.0200 mg/L 001 PYES* No Stationary Copper 0.684 0.0200 mg/L 001 PYES* No Stationary Control of Sample Station 0.0200 mg/L 001 PYES* No Stationary Control of Sample Station Station Stationary Stationary Stationary Stationary Station of Sample Station 128/22 Increase No PYES* No Lastion of Sample Station 12 DAYS Stationary Stationary						OR INSPECTIONS:	FROM EVALUATION	SIGNIFICANT FINDINGS FROM EVALUATION OR INSPECTIONS:
ITT NUMBER: ARR00 8887 AFIN: 58-00272 INDUSTRIAL SECTOR: E REPORT PARAMETER BENCHMARK VALUE QUALITY OR 0.0756 UNITS NUMBER BENCHMARK EXCEEDED? 0.0756 0.001 mg/L 001 YES** NO 0.0684 0.020 mg/L 001 YES** NO 0.0584 0.020 mg/L 001 YES** NO 0.0584 0.020 mg/L 001 YES** NO VES** NO YES** NO YES** NO					DAYS	12	EASURABLE EVENT	TIME SINCE LAST M
ITT NUMBER: ARR00 B887 AFIN: 58-00272 INDUSTRIAL SECTOR: g REPORT PARAMETER BENCHMARK VALUE QUALITY OR 0.684 QUALITY OR 0.684 UNITS NUMBER ENCHMARK EXCEEDED? 0.684 0.0756 <0.01 mg/L 001 YES** [NO 0.684 0.020 mg/L 001 YES** [NO 0.684 0.020 mg/L 001 YES** [NO VES** [NO YES** [NO [YES** [NO VES** [NO [YES** [NO [YES** [NO VES** [NO <th></th> <th></th> <th></th> <th>S</th> <th>INCHE</th> <th>1.54</th> <th>AATE OF RAINFALL</th> <th>ESTIN</th>				S	INCHE	1.54	AATE OF RAINFALL	ESTIN
ITT NUMBER: ARR00 B887 AFN: 58-00272 INDUSTRIAL SECTOR: E REPORT PARAMETER BENCHMARK VALUE CONCENTRATION UNITS NUMBER EXCEEDED? 0.0756 <0.01 mg/L 001 INTES** XNO 0.684 0.020 mg/L 001 INTES** XNO 1 0.684 0.020 mg/L 001 INTES** NO 1 1 1 1 1 1 INTES** NO						12/8/22	LED STORM EVENT	DATE OF SAMP
ITT NUMBER: ARR00 B887 AFIN: 58-00272 INDUSTRIAL SECTOR: F REPORT PARAMETER BENCHMARK VALUE CONCENTRATION UNITS NUMBER EXCEMMARK 0.0756 <0.01 mg/L 001 PKS** XNO 0.684 0.020 mg/L 001 PKS** XNO VES** NO PKS** NO PKS** NO VES**			AENTS:	COMN		ETAILS	STORM EVENT D	
IT NUMBER: ARROD B887 AFIN: 58-00272 INDUSTRIAL SECTOR: F3 REPORT PARAMETER BENCHMARK QUALITY OR UNITS NUMBER EXCEMMARK 0.0756 <0.01 mg/L 001 PYES** NO 0.684 0.020 mg/L 001 PYES** NO VESTOR VITS NUMBER PYES** NO VESTOR 0.684 0.020 mg/L 001 PYES** NO VESTOR VESTOR VITS NUMBER PYES** NO VESTOR 0.684 0.020 mg/L 001 PYES** NO VESTOR VESTOR VESTOR VESTOR VESTOR NO VESTOR VESTOR VESTOR VESTOR NO PYES** NO VESTOR VESTOR VESTOR VESTOR NO PYES** NO VESTOR VESTOR VESTOR VESTOR NO PYES** NO VESTOR VESTOR VESTOR VESTOR VESTOR NO VESTOR VESTOR VESTOR VESTOR NO VESTOR VESTOR VESTOR NO PYES** VESTOR <th></th> <th></th> <th>YES**</th> <th></th> <th></th> <th></th> <th></th> <th></th>			YES**					
ITT NUMBER: ARR00 8887 AFIN: 58-00272 INDUSTRIAL SECTOR: F3 REPORT PARAMETER BENCHMARK VALUE QUALITY OR CONCENTRATION UNITS NUMBER ENCHMARK EXCEEDED? 0.0756 -0.01 mg/L 001 PYES** NO 0.684 0.020 mg/L 001 PYES** NO 1 0.684 0.020 mg/L 001 PYES** NO 1 1 1 1 1 1 1 1 1 0.684 0.020 mg/L 001 1 1 1 1 0.684 0.020 mg/L 001 1			YES**					
IT NUMBER: ARR00 B887 AFIN: 58-00272 INDUSTRIAL SECTOR: 6 REPORT PARAMETER BENCHMARK VALUE QUALITY OR CONCENTRATION UNITS NUMBER EXCEEDED? 0.0756 <0.01			YES**					
ITT NUMBER: ARR00 B887 AFIN: 58-00272 INDUSTRIAL SECTOR: F3 REPORT PARAMETER BENCHMARK VALUE QUALITY OR VALUE QUALTS NUMTS NUMBER BENCHMARK EXCEEDED? 0.0756 <0.01		П	YES**					
IT NUMBER: ARROU B887 AFIN: 58-00272 INDUSTRIAL SECTOR: G REPORT PARAMETER BENCHMARK VALUE QUALITY OR CONCENTRATION UNITS OUTFALL NUMBER BENCHMARK EXCEEDED? 0.0756 <0.01			YES **					
IT NUMBER: ARR00 B887 AFIN: 58-00272 INDUSTRIAL SECTOR: F3 REPORT BENCHMARK QUALITY OR VALUE QUALITY OR CONCENTRATION UNITS NUMBER BENCHMARK EXCEEDED? 0.0756 <0.01			YES**					
ITT NUMBER:ARR00 B887AFIN:58-00272INDUSTRIAL SECTOR:EREPORTBENCHMARK VALUEQUALITY OR CONCENTRATIONUNITSOUTFALL NUMBERBENCHMARK EXCEEDED?0.0756<0.01			YES**					
IT NUMBER:ARR00 B887AFIN:58-00272INDUSTRIAL SECTOR:F3REPORTBENCHMARKQUALITY OR VALUEQUALITY OR CONCENTRATIONUNITSNUMBERBENCHMARK EXCEEDED?0.0756<0.01			YES**					
ITT NUMBER:ARR00 B887AFIN:58-00272INDUSTRIAL SECTOR:F3REPORTBENCHMARK VALUEQUALITY OR CONCENTRATIONUNITSOUTFALL NUMBERBENCHMARK EXCEEDED?PARAMETER0.0756<0.01mg/L001YES**NO0.6840.020mg/L001YES**NOVES**0.05840.020mg/L001YES**NOVES**0.05840.020mg/L001YES**NOVES**0.020mg/L001YES**NOVES**0.020Mg/L0.020WES**NO			YES **					
ITT NUMBER:ARR00 B887AFIN:58-00272INDUSTRIAL SECTOR:F3REPORTBENCHMARK VALUEQUALITY OR CONCENTRATIONUNITSNUMBERBENCHMARK EXCEEDED?0.0756<0.01			YES**					
IT NUMBER: ARR00 B887 AFIN: 58-00272 INDUSTRIAL SECTOR: F3 REPORT PARAMETER BENCHMARK VALUE QUALITY OR CONCENTRATION UNITS OUTFALL NUMBER BENCHMARK EXCEEDED? 0.0756 <0.01			YES**					
IT NUMBER: ARR00 B887 AFIN: 58-00272 INDUSTRIAL SECTOR: F3 REPORT BENCHMARK QUALITY OR OUTFALL BENCHMARK CONCENTRATION UNITS NUMBER EXCEEDED? PARAMETER 0.0756 <0.01			YES**					
IT NUMBER: ARR00 B887 AFIN: 58-00272 INDUSTRIAL SECTOR: F3 REPORT BENCHMARK QUALITY OR OUTFALL BENCHMARK QUALITY OR NUMBER BENCHMARK PARAMETER D.0756 <0.01 mg/L 001 YES** XNO 0.684 0.020 mg/L 001 YES** XNO			YES**					
IT NUMBER: ARR00 B887 AFIN: 58-00272 INDUSTRIAL SECTOR: F3 REPORT PARAMETER BENCHMARK QUALITY OR UNITS OUTFALL BENCHMARK 0.0756 <0.01	is required		YES**	001	mg/L	0.020	0.684	linc
ARR00 B887 AFIN: 58-00272 INDUSTRIAL SECTOR: F3 REPORT BENCHMARK VALUE QUALITY OR CONCENTRATION OUTFALL UNITS BENCHMARK NUMBER BENCHMARK EXCEEDED?	corrective action plan summary		VES**	001	mg/L	<0.01	0.0756	Copper
ARR00 B887 AFIN: 58-00272 INDUSTRIAL SECTOR: F3	**If a benchmark is exceeded, <i>z</i>	HMARK EDED?	BENCH	OUTFALL NUMBER	UNITS	QUALITY OR CONCENTRATION	BENCHMARK VALUE	PARAMETER
ARRON 8887 AFIN: 58-00070 INDUSTRIAL SECTOR: 53		-	1			1		1
	TING VEAR: 2022	REPOR		IAI SECTOR	INDUSTR			

ARKANSAS DEPARTMENT OF ENVIRONMENTAL QUALITY

NOTE: THIS FORM CAN ONLY BE USED AS AN ATTACHMENT TO

If additional room is needed or additional parameters were monitored, attach additional copies of the SWAR Appendix

÷

Appendix I

Summary of Sampling Data





June 11, 2020

Mr. Robbie Getsinger JW Aluminum 777 Tyler Road Russellville, Arkansas 72801

RE: 2020 Storm Water

Dear Mr. Getsinger:

Your Storm Water Annual Report (SWAR) Form should be signed and retained by the permit holder in their storm water record keeping files. The analytical results provided are for the samples collected during the storm event on June 3, 2020 only. If additional storm water samples are collected during this reporting period, the SWAR Form will need to be amended.

Please note: No values reported for this storm water event exceed current ADEQ guidelines listed as parameter benchmark values.

The Parameter Benchmark Values of your required analyses are:

pH 6.0-9.0 s.u.	TSS 100 mg/L
Copper 0.0756 mg/L	Zinc 0.684 mg/L

If you have any questions, please call me at (479) 968-6767 or (800) 530-7968.

Sincerely,

Mike Cole Laboratory Director

Enclosures

220 North Knoxville Russellville, Arkansas 72801 Phone (479) 968-6767 Fax (479) 968-1956

(800) 530-7968 www.eegonline.com 2213 Hawks Landing Fayetteville, Arkansas 72704 Phone (479) 444-0438 Fax (479) 444-0437

ARKANSAS DEPARTMENT OF ENVIRONMENTAL QUALITY STORMWATER ANNUAL REPORT (SWAR) FORM

SWAR APPENDIX ATTACHED?*

XYES NO

PERMIT NUMBER: ARR00	B887 AFIN: 58-002	INDUSTR	IAL SECT	OR: F3	REPOR	ΓING YEAR:	2020
PERMITTEE NAME: James	s Haygood	FACILI	TY NAME:	JW Aluminum	Company		
PHYSICAL ADDRESS: 777 T	yler Road		CITY	Russellville			
		QUALITY OR					
PARAMETER	BENCHMARK VALUE	CONCENTRATION	UNITS	OUTFALL NU	MBER	BENCHMAR	K EXCEEDED?
Total Suspended Solids (TSS)	100	<10	mg/L	001		YES*	* XNO
рH	6.0-9.0	7.2	S.U.	001		YES*	* XNO

**If a benchmark is exceeded, a corrective action plan summary is required

STORM EVENT D	ETAILS		COMMENTS:
DATE OF SAMPLED STORM EVENT	6/3/20		
ESTIMATE OF RAINFALL	1.13	INCHES	
TIME SINCE LAST MEASURABLE EVENT	6	DAYS	

SIGNIFICANT FINDINGS FROM EVALUATION OR INSPECTIONS:

CORRECTIVE ACTION PLAN SUMMARY, INCLUDING STATUS OF ANY CORRECTIVE ACTIONS NOT YET COMPLETED:

*If additional room is needed or additional parameters were monitored, attach SWAR Appendix, found on ADEQ website: www.adeq.state.ar.us

I CERTIFY UNDER PENALTY OF LAW THAT I HAVE PERSONALLY EXAMINED AND AM FAMILIAR WITH THE INFORMATION SUBMITTED HEREIN; AND BASED ON MY INQUIRY OF THOSE INDIVIDUALS IMMEDIATELY RESPONSIBLE FOR OBTAINING THE INFORMATION, I BELIEVE THE SUBMITTED INFORMATION IS TRUE, ACCURATE AND COMPLETE. I AM AWARE THAT THERE ARE SIGNIFICANT PENALTIES FOR SUBMITTING FALSE INFORMATION, INCLUDING THE POSSIBILITY OF FINE AND IMPRISONMENT.

SIGNATURE & DATE

PRINTED NAME & TITLE OF OFFICIAL

ARKANSAS DEPARTMENT OF ENVIRONMENTAL QUALITY 5301 NORTHSHORE DRIVE / NORTH LITTLE ROCK / ARKANSAS 72118-5317 / TELEPHONE 501-682-0744 / FAX 501-682-0880 www.adeq.state.ar.us

ARKANSAS DEPARTMENT OF ENVIRONMENTAL QUALITY SWAR APPENDIX

NOTE: THIS FORM CAN ONLY BE USED AS AN ATTACHMENT TO THE SWAR FORM, NOT AS THE SOLE REPORTING FORM

PERMIT NUMBER:	ARR00 B887	AFIN: 58-00272	INDUSTRIAL SECTOR:	F3
----------------	------------	----------------	--------------------	----

REPORTING YEAR: 2020

	BENCHMARK	QUALITY OR		OUTFALL	BENCHM	IARK	
PARAMETER	VALUE	CONCENTRATION	UNITS	NUMBER	EXCEEI	DED?	*:
Copper	0.0756	0.00080	mg/L	001	YES**	XNO	C
Zinc	0.684	<0.01	mg/L	001	YES**	XNO	is
					YES**	NO	
					YES**	NO	
					YES**	NO	
					YES**	NO	
					YES**	NO	
					YES**	NO	
					YES**	NO	
					YES**	NO	
					YES**	NO	
					YES**	NO	
					YES**	NO	
					YES**	NO	
					YES**	NO	

****If a benchmark is exceeded, a**

corrective action plan summary is required

STORM EVENT D	ETAILS		COMMENTS:
DATE OF SAMPLED STORM EVENT	6/3/20		
ESTIMATE OF RAINFALL	1.13	INCHES	
TIME SINCE LAST MEASURABLE EVENT	6	DAYS	

SIGNIFICANT FINDINGS FROM EVALUATION OR INSPECTIONS:

CORRECTIVE ACTION PLAN SUMMARY, INCLUDING STATUS OF ANY CORRECTIVE ACTIONS NOT YET COMPLETED:

If additional room is needed or additional parameters were monitored, attach additional copies of the SWAR Appendix

		جیا							<u> </u>	r				 					ר
	Environmental Enterprise Group, Inc. 220 North Knoxville Russellville, Arkansas 72801 (479) 968-6767 Fax (479) 968-1956	13 @ 132	Temp: 23.)	2 & L	Remarks	(Flease rible special detection limits below.)										G	[5]		
	Arkar Arkar Arkar	L Ha	Temp:	By: M&		detecti					Ì					Time: (DOD)	Time: 0937		
	al Ente sellville 767 Fa				ol ol	e E				R						Q	oe.	l	
	nment Russ 968-67				_aboratory Control	Number				0620036		5				Date Date	ate: 6 - 4 - 70	7.	
	Enviro (479)									30			÷	 		Dat	Date: <i>b</i> -		
	I												·	 					
	i								3								A		
						·			Tu' Cn			×				m			
									SST SST	×	×					Relinquished by:	Received by Laborato	-	
	·	┝─┸						trix	Other					 		quishe	ived b		
	0						2	Sample Matrix	Air Sludge							Relin	Rece		ł
•	hh of						0	Samp	Vater Soil	×	×	x				0	0		
	ennoso-so			-	· · · · · ·			rved	None Ice	×	×			 	~~~	Time: 1440			-
							nted :- M Ke	Prese	HCL					 			<u>ح</u>		
	K	:	734		490 er #:		Printed :	Method Preserved	EONH HOAN		×			 		Date: 4/3/30	0ate: 120	ĺ	
	ē		58-6		90-67 e Ord		<u>г</u>	Σ	L					 			ھۃ		
		Phone #:	(479) 858-67	Fax #:	(479) 890-6490 Purchase Order #:				# of Containers	-	-	0							
		à	4	Ш	2 2		ļ	9			_								
					5			Cont. Type	.jsel9	×	 ×	×							
					K 728				Grab	×	×	×					ľ		
					e, AR		s(s):		.qmoD							6			
	Se Grou				r:		nature	1	Time	1322	9	1			k	2			
•	nterpris	ŀ			Russi		elSig) 	Date	6320		1				4	Snew		
	Towizer	me:	Ę		s or N	•	rsonn	<u>_</u>	ö	613				 			1		
	Environmental Enterprise Group, Inc.	ny Na	umint		Vler R Name	water	ng Pe	2	le I.D.	001	001	001				lisher	ed by:	ents:	
	Environmental Enterprise Group, Inc.	Company Name:	JW Aluminum	Address:	777 Tyler Road Russellville, AR 72801 Project Name or Number:	Stormwater	Sampling Personnel Signature(s):		Sample I.D.	Outfall 001	Outfall 001	Outfall 001				Relinquished by	Received by:	Comments:	
		0	<u>ر</u>	≪	<u></u> 1⊡	Ų	<u>س</u> ا					0	Į		L			10	



June 11, 2020 Control No. 245777R Page 3 of 4

JW Aluminum 777 Tyler Road Russellville, AR 72801

ANALYTICAL RESULTS

AIC No. 245777-1

Sample Identification: L665-056442 0620036 Outfall 001 03-Jun-2020 1322

Analyte		Result	RL	Units	Qualifier
Total Suspended Solids USGS I 3765 85	Prep: 08-Jun-2020 1327 by 330	< 10 Analyzed: 09-Ju	10 n-2020 1150 by 330	mg/l Batch: W72343	_
Copper EPA 200.8	Prep: 05-Jun-2020 0953 by 313	0.00080 Analyzed: 05-Ju	0.0005 n-2020 1234 by 313	mg/l Batch: S49245	
Zinc EPA 200.8	Prep: 05-Jun-2020 0953 by 313	< 0.01 Analyzed: 05-Ju	0.01 n-2020 1234 by 313	mg/l Batch: S49245	





June 11, 2020 Control No. 245777R Page 4 of 4

JW Aluminum 777 Tyler Road Russellville, AR 72801

DUPLICATE RESULTS

• • •			.		RPD				
Analyte		AIC No.	Result	RPD	Limit	Preparation Date	Analysis Date	Dil	Qual
Total Suspended Solids		245795-1	370 mg/l			08Jun20 1327 by 330	09Jun20 1150 by 330		
	Batch: W72343	Duplicate	380 mg/l	0.803	20.0	08Jun20 1327 by 330	09Jun20 1150 by 330		

LABORATORY CONTROL SAMPLE RESULTS

	Spike									
Analyte	Amount	%	Limits	RPD	Limit	Batch	Preparation Date	Analysis Date	Dil	Qual
Copper	0.02 mg/l	95.0	85.0-115			S49245	05Jun20 0953 by 313	05Jun20 1127 by 313		
Zinc	0.02 mg/l	95.5	85.0-115			S49245	05Jun20 0953 by 313	05Jun20 1127 by 313		

MATRIX SPIKE SAMPLE RESULTS

Analyte	Spike Sample Amount	%	Limits	Batch	Preparation Date	Analysis Date	Dil	Qual
Copper	245732-1 0.02 mg/l	90.0	75.0-125	S49245	05Jun20 0953 by 313	05Jun20 1131 by 313		
	245732-1 0.02 mg/l	94.3	75.0-125	S49245	05Jun20 0953 by 313	05Jun20 1138 by 313		
	Relative Percent Difference	: 3.63	20.0	S49245				
Zinc	245732-1 0.02 mg/l	83.8	75.0-125	S49245	05Jun20 0953 by 313	05Jun20 1131 by 313		
	245732-1 0.02 mg/l	91.8	75.0-125	S49245	05Jun20 0953 by 313	05Jun20 1138 by 313		
	Relative Percent Difference	: 7.32	20.0	S49245				

LABORATORY BLANK RESULTS

				QC			
Analyte	Result	RL	LOQ	Sample	Preparation Date	Analysis Date	Qual
Total Suspended Solids	< 10 mg/l	10	10	W72343-1	08Jun20 1327 by 330	09Jun20 1150 by 330	
Copper	< 0.0003 mg/l	0.0003	0.0005	S49245-1	05Jun20 0953 by 313	05Jun20 1124 by 313	
Zinc	< 0.005 mg/l	0.005	0.01	S49245-1	05Jun20 0953 by 313	05Jun20 1124 by 313	





220 North Knoxville Russellville, Arkansas 72801 Phone (479) 968-6767 Fax (479) 968-1956 www.eegonline.com

Client: JW Aluminum Date of Sample: 6/3/20 Time of Sample: 1322 Date Received: 6/3/20 Sample Collected From: Outfall 001 Sample Collected By: Mike Cole Sample Matrix: Storm Water Job Number:L665-056442Date of Report:6/9/20P.O. Number:Not GivenControl Number:0620036Sample I.D.:Outfall 001Delivered By:M. Cole

ANALYSIS REPORT

Parameter	Init.	Date	Time	Concentration	Units	Method
pН	MEC	6/3/20	1326	7.2		4500H+*

QUALITY CONTROL

Parameter	Orig. Value	Dup. Value	Rel. % Difference
рН	7.09	7.08	0.14

All instruments have been calibrated on a daily basis. Each day, Quality Control procedures have been performed on 10% of all analysis.

* Approved by Standard Methods Committee, 2011.

nen

the als

Reviewed by

Reviewed by



July 1, 2021

Mr. Kole Gray JW Aluminum 777 Tyler Road Russellville, Arkansas 72801

RE: 2021 Storm Water

Dear Mr. Gray:

Your Storm Water Annual Report (SWAR) Form should be signed and retained by the permit holder in their storm water record keeping files. The analytical results provided are for the samples collected during the storm event on June 21, 2021 only. If additional storm water samples are collected during this reporting period, the SWAR Form will need to be amended.

Please note: No values reported for this storm water event exceed current ADEQ guidelines listed as parameter benchmark values.

The Parameter Benchmark Values of your required analyses are:

pH 6.0-9.0 s.u.	TSS 100 mg/L
Copper 0.0756 mg/L	Zinc 0.684 mg/L

If you have any questions, please call me at (479) 968-6767 or (800) 530-7968.

Sincerely,

Mike Cole Laboratory Director

Enclosures

220 North Knoxville Russellville, Arkansas 72801 Phone (479) 968-6767 Fax (479) 968-1956

(800) 530-7968 www.eegonline.com 2213 Hawks Landing Fayetteville, Arkansas 72704 Phone (479) 444-0438 Fax (479) 444-0437

ARKANSAS DEPARTMENT OF ENVIRONMENTAL QUALITY STORMWATER ANNUAL REPORT (SWAR) FORM

SWAR APPENDIX ATTACHED?*

XYES NO

PERMIT NUMBER: ARR00	B887 AFIN: 58-002	INDUSTR	IAL SECT	OR: <u>F3</u>	REPOR	TING YEAR:	2021
PERMITTEE NAME: James	s Haygood	FACILI	TY NAME	: JW Aluminum	Company		
PHYSICAL ADDRESS: 777 T	yler Road		CITY	: Russellville			
		QUALITY OR					
PARAMETER	BENCHMARK VALUE	CONCENTRATION	UNITS	OUTFALL NU	MBER	BENCHMAR	K EXCEEDED?
Total Suspended Solids (TSS)	100	35	mg/L	001		YES*	* XNO
рH	6.0-9.0	7.0	S.U.	001		YES*	* XNO

**If a benchmark is exceeded, a corrective action plan summary is required

STORM EVENT D	ETAILS		COMMENTS:
DATE OF SAMPLED STORM EVENT	6/21/21		
ESTIMATE OF RAINFALL	1.15	INCHES	
TIME SINCE LAST MEASURABLE EVENT	14	DAYS	

SIGNIFICANT FINDINGS FROM EVALUATION OR INSPECTIONS:

CORRECTIVE ACTION PLAN SUMMARY, INCLUDING STATUS OF ANY CORRECTIVE ACTIONS NOT YET COMPLETED:

*If additional room is needed or additional parameters were monitored, attach SWAR Appendix, found on ADEQ website: www.adeq.state.ar.us

I CERTIFY UNDER PENALTY OF LAW THAT I HAVE PERSONALLY EXAMINED AND AM FAMILIAR WITH THE INFORMATION SUBMITTED HEREIN; AND BASED ON MY INQUIRY OF THOSE INDIVIDUALS IMMEDIATELY RESPONSIBLE FOR OBTAINING THE INFORMATION, I BELIEVE THE SUBMITTED INFORMATION IS TRUE, ACCURATE AND COMPLETE. I AM AWARE THAT THERE ARE SIGNIFICANT PENALTIES FOR SUBMITTING FALSE INFORMATION, INCLUDING THE POSSIBILITY OF FINE AND IMPRISONMENT.

SIGNATURE & DATE

PRINTED NAME & TITLE OF OFFICIAL

ARKANSAS DEPARTMENT OF ENVIRONMENTAL QUALITY 5301 NORTHSHORE DRIVE / NORTH LITTLE ROCK / ARKANSAS 72118-5317 / TELEPHONE 501-682-0744 / FAX 501-682-0880 www.adea.state.ar.us

ARKANSAS DEPARTMENT OF ENVIRONMENTAL QUALITY SWAR APPENDIX

NOTE: THIS FORM CAN ONLY BE USED AS AN ATTACHMENT TO THE SWAR FORM, NOT AS THE SOLE REPORTING FORM

 PERMIT NUMBER:
 ARR00 B887
 AFIN:
 58-00272

INDUSTRIAL SECTOR: F3

REPORTING YEAR: 2021

	BENCHMARK	QUALITY OR		OUTFALL	BENCHMA	
PARAMETER	VALUE	CONCENTRATION	UNITS	NUMBER	EXCEEDE	D? '
Copper	0.0756	<0.01	mg/L	001	YES**	(NO (
Zinc	0.684	0.010	mg/L	001	YES**	(NO i
					YES**	NO
					YES**	NO
					YES**	NO
					YES**	NO
					YES**	NO
					YES**	NO
					YES**	NO
					YES**	NO
					YES**	NO
					YES**	NO
					YES**	NO
					YES**	NO
					YES**	NO

**If a benchmark is exceeded, a

corrective action plan summary is required

STORM EVENT D	ETAILS		COMMENTS:
DATE OF SAMPLED STORM EVENT	6/21/21		
ESTIMATE OF RAINFALL	1.15	INCHES	
TIME SINCE LAST MEASURABLE EVENT	14	DAYS	

SIGNIFICANT FINDINGS FROM EVALUATION OR INSPECTIONS:

CORRECTIVE ACTION PLAN SUMMARY, INCLUDING STATUS OF ANY CORRECTIVE ACTIONS NOT YET COMPLETED:

If additional room is needed or additional parameters were monitored, attach additional copies of the SWAR Appendix

Environmen PROVIDING CUST	•					1990 1990 1990			l	, W	७ ४२ ऽ।		0	5-	18	V	ð								Russellvill	256424 terprise Group, Inc. 220 North Knoxville le, Arkansas 72801 Fax (479) 968-1956
Company Nar	ne:			14			Phone #:	-					Æ.			1151					1			_	-	pH: 7,0 @ 124
JW Aluminu Address:	m						(479) 858 Fax #:	8-67	734			_	i				_									Temp: 24,0 By: Mec
		aalhilla		0 7 J	001				100				ſ													on met
777 Tyler Ro Project Name			AR	12	001		(479) 890 Purchase (_	1					_							Laboratory Control Number	Remarks (Please note special
Stormwater																		-			1					detection limits below.)
Sampling Per	sonnel S M (N	ignature(s):					Pr	inte M		ĸ	r.	IC.	١.												
			<u> </u>		Cont.	Гуре	Γ	M					ved		amp	ple	Mat	rix								
Sample I.D.	Date	Time	Comp.	Grab	Plast.	Glass	# of Containers	H2SO4	HNO3	NAOH	ЧСГ	e	None	Water	Soil	Air	Sludge	Other	TSS	Zn, Cu	PN					
Outfall 001	6/2/101	1237		x			1		1			x		x					x						0621140	
Outfall 001	(1)	1237		x	x		1		x			x		x						x					1	
Outfall 001	11	1241		x	х		0							x							x					
	1														-											ļ
													+								-		+			
																	Γ									
Relinquished	1/1	N/	N						ate:	1/2	. []]		me:	20	\$	Re	elinq	uist		y:	ia	A			Date: 6(U)U	Time:
Received by:		28810	n	A						11	, V		me: 32	D					6yı	abo	rator	y:) where	\	Date: 6 · ZZ · Z /	Time: 0938
Comments:										.,		 									<u> </u>	<u>(E)</u>		 X		z.6°c



July 01, 2021 Control No. 256424R Page 3 of 4

JW Aluminum 777 Tyler Road Russellville, AR 72801

ANALYTICAL RESULTS

AIC No. 256424-1

Sample Identification: L665-057825 0621140 Outfall 001 21-Jun-2021 1237

Analyte		Result	RL	Units	Qualifier
Total Suspended Solids USGS I 3765 85	Prep: 23-Jun-2021 1301 by 330	35 Analyzed: 24-Ju	10 n-2021 1216 by 330	mg/l Batch: W76229	
Copper EPA 200.7	Prep: 22-Jun-2021 1335 by 330	< 0.01 Analyzed: 23-Ju	0.01 n-2021 1221 by 328	mg/l Batch: S51200	
Zinc EPA 200.7	Prep: 22-Jun-2021 1335 by 330	0.010 Analyzed: 24-Ju	0.01 n-2021 1357 by 328	mg/l Batch: S51200	





July 01, 2021 Control No. 256424R Page 4 of 4

JW Aluminum 777 Tyler Road Russellville, AR 72801

DUPLICATE RESULTS

					RPD				
Analyte		AIC No.	Result	RPD	Limit	Preparation Date	Analysis Date	Dil	Qual
Total Suspended Solids		256402-21	12 mg/l			23Jun21 1301 by 330	24Jun21 1216 by 330		
	Batch: W76229	Duplicate	12 mg/l	0.00	20.0	23Jun21 1301 by 330	24Jun21 1216 by 330		
Total Suspended Solids		256402-22	11 mg/l			23Jun21 1301 by 330	24Jun21 1216 by 330		
·	Batch: W76229	Duplicate	11 mg/l	0.00	20.0	23Jun21 1301 by 330	24Jun21 1216 by 330		

LABORATORY CONTROL SAMPLE RESULTS

	Spike									
Analyte	Amount	%	Limits	RPD	Limit	Batch	Preparation Date	Analysis Date	Dil	Qual
Copper	0.2 mg/l	86.4	85.0-115			S51200	22Jun21 1335 by 330	23Jun21 1152 by 328		
Zinc	0.2 mg/l	95.8	85.0-115			S51200	22Jun21 1335 by 330	24Jun21 1344 by 328		

MATRIX SPIKE SAMPLE RESULTS

	Spike							
Analyte	Sample Amount	%	Limits	Batch	Preparation Date	Analysis Date	Dil	Qual
Copper	256426-1 0.2 mg/l	83.3	75.0-125	S51200	22Jun21 1335 by 330	23Jun21 1155 by 328		
	256426-1 0.2 mg/l	79.7	75.0-125	S51200	22Jun21 1335 by 330	23Jun21 1158 by 328		
	Relative Percent Difference:	2.74	20.0	S51200				
Zinc	256426-1 0.2 mg/l	98.5	75.0-125	S51200	22Jun21 1335 by 330	24Jun21 1346 by 328		
	256426-1 0.2 mg/l	95.6	75.0-125	S51200	22Jun21 1335 by 330	24Jun21 1350 by 328		
	Relative Percent Difference:	2.97	20.0	S51200				

LABORATORY BLANK RESULTS

				QC			
Analyte	Result	RL	LOQ	Sample	Preparation Date	Analysis Date	Qual
Total Suspended Solids	< 5 mg/l	5	5	W76229-1	23Jun21 1301 by 330	24Jun21 1216 by 330	
Copper	< 0.006 mg/l	0.006	0.01	S51200-1	22Jun21 1335 by 330	23Jun21 1149 by 328	
Zinc	< 0.007 mg/l	0.007	0.01	S51200-1	22Jun21 1335 by 330	24Jun21 1341 by 328	





220 North Knoxville Russellville, Arkansas 72801 Phone (479) 968-6767 Fax (479) 968-1956 www.eegonline.com

Client: JW Aluminum Date of Sample: 6/21/21 Time of Sample: 1241 Date Received: 6/21/21 Sample Collected From: Outfall 001 Sample Collected By: Mike Cole Sample Matrix: Storm Water

Job Number:L665-057825Date of Report:6/29/21P.O. Number:Not GivenControl Number:0621140Sample I.D.:Outfall 001Delivered By:M. Cole

ANALYSIS REPORT

Parameter pH	Init. MEC	Date 6/21/21	Time 1241	Concentration 7.0	Units	Method 4500H+ *

QUALITY CONTROL

Parameter	Orig. Value	Dup. Value	Rel. % Difference
pН	7.30	7.31	0.14

All instruments have been calibrated on a daily basis. Each day, Quality Control procedures have been performed on 10% of all analysis.

* Approved by Standard Methods Committee, 2011.

inen

Reviewed by

No aly

Reviewed by



December 19, 2022

Mr. Kole Gray JW Aluminum 777 Tyler Road Russellville, Arkansas 72801

RE: 2022 Storm Water

Dear Mr. Gray:

Your Storm Water Annual Report (SWAR) Form should be signed and retained by the permit holder in their storm water record keeping files. The analytical results provided are for the samples collected during the storm event on December 8, 2022, only. If additional storm water samples are collected during this reporting period, the SWAR Form will need to be amended.

Please note: No values reported for this storm water event exceed current ADEQ guidelines listed as parameter benchmark values.

The Parameter Benchmark Values of your required analyses are:

pH 6.0-9.0 s.u.	TSS 100 mg/L
Copper 0.0756 mg/L	Zinc 0.684 mg/L

If you have any questions, please call me at (479) 968-6767 or (800) 530-7968.

Sincerely,

men

Stacy Ness Laboratory Administrative Assistant

Enclosures

220 North Knoxville Russellville, Arkansas 72801 Phone (479) 968-6767 Fax (479) 968-1956

(800) 530-7968 www.eegonline.com 2213 Hawks Landing Fayetteville, Arkansas 72704 Phone (479) 444-0438 Fax (479) 444-0437

ARKANSAS DEPARTMENT OF ENVIRONMENTAL QUALITY **STORMWATER ANNUAL REPORT (SWAR) FORM**

SWAR APPENDIX ATTACHED?*

X YES NO

2022

PERMIT NUMBER: ARR00	B887 AFIN: 58-002	INDUSTR	IAL SECTO	OR: F3	REPORTI	NG YEAR:	2022
PERMITTEE NAME: Mike	FACILI	CILITY NAME: JW Aluminum Company					
PHYSICAL ADDRESS: 777 Tyler Road			CITY:	Russellville			
		QUALITY OR					
PARAMETER	BENCHMARK VALUE	CONCENTRATION	UNITS	OUTFALL NUN	MBER 1	BENCHMARK	EXCEEDED?
Total Suspended Solids (TSS)	100	<10	mg/L	001		YES**	XNO
рН	6.0-9.0	7.2	S.U.	001		YES**	XNO

**If a benchmark is exceeded, a corrective action plan summary is required

STORM EVENT D	ETAILS	COMMENTS:	
DATE OF SAMPLED STORM EVENT	12/8/22		
ESTIMATE OF RAINFALL	1.54	INCHES	
TIME SINCE LAST MEASURABLE EVENT	12	DAYS	

SIGNIFICANT FINDINGS FROM EVALUATION OR INSPECTIONS:

CORRECTIVE ACTION PLAN SUMMARY, INCLUDING STATUS OF ANY CORRECTIVE ACTIONS NOT YET COMPLETED:

*If additional room is needed or additional parameters were monitored, attach SWAR Appendix, found on ADEQ website: www.adeq.state.ar.us

I CERTIFY UNDER PENALTY OF LAW THAT I HAVE PERSONALLY EXAMINED AND AM FAMILIAR WITH THE INFORMATION SUBMITTED HEREIN; AND BASED ON MY INQUIRY OF THOSE INDIVIDUALS IMMEDIATELY RESPONSIBLE FOR OBTAINING THE INFORMATION, I BELIEVE THE SUBMITTED INFORMATION IS TRUE, ACCURATE AND COMPLETE. I AM AWARE THAT THERE ARE SIGNIFICANT PENALTIES FOR SUBMITTING FALSE INFORMATION, INCLUDING THE POSSIBILITY OF FINE AND IMPRISONMENT.

SIGNATURE & DATE

PRINTED NAME & TITLE OF OFFICIAL

ARKANSAS DEPARTMENT OF ENVIRONMENTAL QUALITY 5301 NORTHSHORE DRIVE / NORTH LITTLE ROCK / ARKANSAS 72118-5317 / TELEPHONE 501-682-0744 / FAX 501-682-0880 www.adea.state.ar.us

ARKANSAS DEPARTMENT OF ENVIRONMENTAL QUALITY **SWAR APPENDIX**

NOTE: THIS FORM CAN ONLY BE USED AS AN ATTACHMENT TO THE SWAR FORM, NOT AS THE SOLE REPORTING FORM

PERMIT NUMBER: ARR00 B887 AFIN: 58-00272 INDUSTRIAL SECTOR: F3 REPORTING YEAR: 2022

	BENCHMARK	QUALITY OR		OUTFALL	BENCHMA	RK
PARAMETER	VALUE	CONCENTRATION	UNITS	NUMBER	EXCEEDE	D?
Copper	0.0756	<0.01	mg/L	001	YES**	ΧNΟ
Zinc	0.684	0.020	mg/L	001	YES**	XNO
					YES**	NO
					YES**	NO
					YES**	NO
					YES**	NO
					YES**	NO
					YES**	NO
					YES**	NO
					YES**	NO
					YES**	NO
					YES**	NO
					YES**	NO
					YES**	NO
					YES**	NO

**If a benchmark is exceeded, a

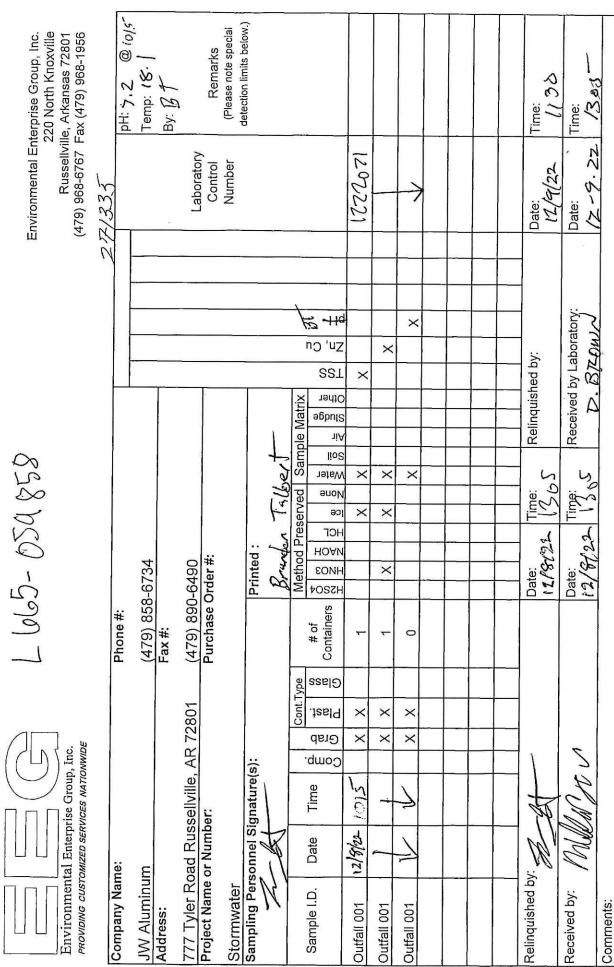
corrective action plan summary is required

STORM EVENT D	COMMENTS:		
DATE OF SAMPLED STORM EVENT	12/8/22		
ESTIMATE OF RAINFALL	1.54	INCHES	
TIME SINCE LAST MEASURABLE EVENT	12	DAYS	

SIGNIFICANT FINDINGS FROM EVALUATION OR INSPECTIONS:

CORRECTIVE ACTION PLAN SUMMARY, INCLUDING STATUS OF ANY CORRECTIVE ACTIONS NOT YET COMPLETED:

If additional room is needed or additional parameters were monitored, attach additional copies of the SWAR Appendix



5.5

52



December 19, 2022 Control No. 271335 Page 3 of 4

JW Aluminum 777 Tyler Road Russellville, AR 72801

ANALYTICAL RESULTS

AIC No. 271335-1

Sample Identification: L665-059858 1222071 Outfall 001 08-Dec-2022 1015

Analyte		Result	RL	Units	Qualifier
Total Suspended Solids SM 2540 D 2015	Prep: 12-Dec-2022 1027 by 375	< 10 Analyzed: 12-Dec-	10 2022 1559 by 375	mg/l Batch: W81674	
Copper EPA 200.7	Prep: 12-Dec-2022 1504 by 374	< 0.01 Analyzed: 16-Dec-	0.01 2022 1100 by 374	mg/l Batch: S53529	
Zinc EPA 200.7	Prep: 12-Dec-2022 1504 by 374	0.020 Analyzed: 16-Dec-	0.01 2022 1100 by 374	mg/l Batch: S53529	





December 19, 2022 Control No. 271335 Page 4 of 4

JW Aluminum 777 Tyler Road Russellville, AR 72801

DUPLICATE RESULTS

					RPD				
Analyte		AIC No.	Result	RPD	Limit	Preparation Date	Analysis Date	Dil	Qual
Total Suspended Solids		271350-1	< 10 mg/l			12Dec22 1027 by 375	12Dec22 1559 by 375		
	Batch: W81674	Duplicate	< 10 mg/l	0.00	20.0	12Dec22 1028 by 375	12Dec22 1559 by 375		

LABORATORY CONTROL SAMPLE RESULTS

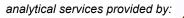
	Spike									
Analyte	Amount	%	Limits	RPD	Limit	Batch	Preparation Date	Analysis Date	Dil	Qual
Total Suspended Solids	2000 mg/l	98.8	80.0-120			W81674	12Dec22 1028 by 375	12Dec22 1559 by 375		
Copper	0.2 mg/l	96.5	85.0-115			S53529	12Dec22 1503 by 374	16Dec22 1007 by 374		
Zinc	0.2 mg/l	99.2	85.0-115			S53529	12Dec22 1503 by 374	16Dec22 1007 by 374		

MATRIX SPIKE SAMPLE RESULTS

		Spike							
Analyte	Sample	Amount	%	Limits	Batch	Preparation Date	Analysis Date	Dil	Qual
Copper	271289-4	0.2 mg/l	94.4	75.0-125	S53529	12Dec22 1503 by 374	16Dec22 1010 by 374		
	271289-4	0.2 mg/l	91.5	75.0-125	S53529	12Dec22 1503 by 374	16Dec22 1012 by 374		
	Relative Pe	rcent Difference:	3.02	20.0	S53529				
Zinc	271289-4	0.2 mg/l	100	75.0-125	S53529	12Dec22 1503 by 374	16Dec22 1010 by 374		
	271289-4	0.2 mg/l	98.8	75.0-125	S53529	12Dec22 1503 by 374	16Dec22 1012 by 374		
	Relative Pe	rcent Difference:	0.963	20.0	S53529				

LABORATORY BLANK RESULTS

				QC			
Analyte	Result	RL	LOQ	Sample	Preparation Date	Analysis Date	Qual
Total Suspended Solids	< 10 mg/l	10	10	W81674-1	12Dec22 1028 by 375	12Dec22 1559 by 375	
Copper	< 0.006 mg/l	0.006	0.01	S53529-1	12Dec22 1503 by 374	16Dec22 1004 by 374	
Zinc	< 0.005 mg/l	0.005	0.01	S53529-1	12Dec22 1503 by 374	16Dec22 1004 by 374	







220 North Knoxville Russellville, Arkansas 72801 Phone (479) 968-6767 Fax (479) 968-1956 www.eegonline.com

Client: JW Aluminum Date of Sample: 12/8/22 Time of Sample: 1015 Date Received: 12/8/22 Sample Collected From: Outfall 001 Sample Collected By: Brandon Talbert Sample Matrix: Storm Water Job Number:L665-059858Date of Report:12/16/22P.O. Number:Not GivenControl Number:1222071Sample I.D.:Outfall 001Delivered By:Brandon Talbert

ANALYSIS REPORT

Parameter	Init.	Date	Time	Concentration	Units	Method
pН	BT	12/8/22	1015	7.2		4500H+*

QUALITY CONTROL

Parameter	Orig. Value	Dup. Value	Rel. % Difference
pН	6.66	6.67	0.15

All instruments have been calibrated on a daily basis. Each day, Quality Control procedures have been performed on 10% of all analysis.

* Approved by Standard Methods Committee, 2011.

nen

Br halt

Reviewed by

Reviewed by



March 24, 2023

Mr. Kole Gray JW Aluminum 777 Tyler Road Russellville, Arkansas 72801

RE: 2023 Storm Water

Dear Mr. Gray:

Your Storm Water Annual Report (SWAR) Form should be signed and retained by the permit holder in their storm water record keeping files. The analytical results provided are for the samples collected during the storm event on March 16, 2023, only. If additional storm water samples are collected during this reporting period, the SWAR Form will need to be amended.

Please note: No values reported for this storm water event exceed current ADEQ guidelines listed as parameter benchmark values.

The Parameter Benchmark Values of your required analyses are:

pH 6.0-9.0 s.u.	TSS 100 mg/L
Copper 0.0756 mg/L	Zinc 0.684 mg/L

If you have any questions, please call me at (479) 968-6767.

Sincerely,

men

Stacy Ness Laboratory Administrative Assistant

Enclosures

220 North Knoxville Russellville, Arkansas 72801 Phone (479) 968-6767 Fax (479) 968-1956

ELECTRONIC MAIL ONLY www.eegonline.com 2213 Hawks Landing Fayetteville, Arkansas 72704 Phone (479) 444-0438 Fax (479) 444-0437

ARKANSAS DEPARTMENT OF ENERGY & ENVIRONMENT STORMWATER ANNUAL REPORT (SWAR) FORM

777 Tyler Road

SWAR APPENDIX ATTACHED?*

X YES \square NO

PERMIT NUMBER:	ARR00 B887	AFIN:	58-00272	_ INDUSTRIAL SECTOR:	F3	REPORTING YEAR:	2023
PERMITTEE NAM	1E: Mike Whitten			FACILITY NAME: J	W Aluminur	n Company	

PERMITTEE NAME:

PHYSICAL ADDRESS:

CITY: Russellville

PARAMETER	BENCHMARK VALUE	QUALITY OR CONCENTRATION	UNITS	OUTFALL NUMBER	BENCHMARK EXCEEDED?
Total Suspended Solids (TSS)	100	<10	mg/L	001	\Box YES** \overline{X} NO
pH	6.0-9.0	7.0	S.U.	001	\Box YES** \blacksquare NO

**If a benchmark is exceeded, a corrective action plan summary is required

WAS SAMPLE TAKEN FROM THE OU	TFALL	OF A HOI	LDING POND OR BASIN?	\Box YES	X NO	If NO, complete Storm Event Details below.
STORM EVENT DETAI	LS				COMME	ENTS:
DATE OF SAMPLED STORM EVENT	3/16/23	3				
ESTIMATE OF RAINFALL	0.85	INCHES				
TIME SINCE LAST MEASURABLE EVENT	7	DAYS				

Significant findings from evaluations or inspections:

Corrective Action Plan (CAP) summary, including the status of any Corrective Actions not yet completed:

*If additional room is needed, or additional parameters were monitored, attach SWAR Appendix, which may be found at the following web address:

www.adeq.state.ar.us

I CERTIFY UNDER PENALTY OF LAW THAT I HAVE PERSONALLY EXAMINED AND AM FAMILIAR WITH THE INFORMATION SUBMITTED HEREIN; AND BASED ON MY INQUIRY OF THOSE INDIVIDUALS IMMEDIATELY RESPONSIBLE FOR OBTAINING THE INFORMATION, I BELIEVE THE SUBMITTED INFORMATION IS TRUE, ACCURATE AND COMPLETE. I AM AWARE THAT THERE ARE SIGNIFICANT PENALTIES FOR SUBMITTING FALSE INFORMATION, INCLUDING THE POSSIBILITY OF FINE AND IMPRISONMENT.

SIGNATURE & DATE

PRINTED NAME & TITLE OF OFFICIAL

ARKANSAS DEPARTMENT OF ENERGY & ENVIRONMENT 5301 NORTHSHORE DRIVE / NORTH LITTLE ROCK / ARKANSAS 72118-5317 TELEPHONE 501-682-0744 / FAX 501-682-0880 / www.adeq.state.ar.us

ARKANSAS DEPARTMENT OF ENERGY & ENVIRONMENT SWAR APPENDIX

NOTE: THIS FORM CAN ONLY BE USED AS AN ATTACHMENT TO THE SWAR FORM, NOT AS THE SOLE REPORTING FORM

PERMIT NUMBER:	ARR00 B887	A

AFIN: <u>58-00272</u>

INDUSTRIAL SECTOR: <u>F3</u>

REPORTING YEAR: 2023

PARAMETER	BENCHMARK VALUE	QUALITY OR CONCENTRATION	UNITS	OUTFALL NUMBER	BENCHM EXCEEI	
Copper	0.0756 mg/L	< 0.01	mg/L	001	YES**	XNO
Zinc	0.684 mg/L	0.012	mg/L	001	YES**	XNO
					YES**	NO
					YES**	NO
					YES**	NO
					YES**	NO
					YES**	NO
					YES**	NO
					YES**	NO
					YES**	NO
					YES**	NO
					YES**	NO
					YES**	NO
					YES**	NO
					YES**	NO

****If a benchmark is exceeded, a corrective action plan summary**

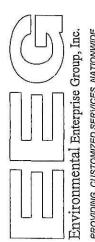
is required

STORM EVENT D	ETAILS		COMMENTS:
DATE OF SAMPLED STORM EVENT	3/16/23		
ESTIMATE OF RAINFALL	0.85	INCHES	
TIME SINCE LAST MEASURABLE EVENT	7	DAYS	

SIGNIFICANT FINDINGS FROM EVALUATION OR INSPECTIONS:

CORRECTIVE ACTION PLAN SUMMARY, INCLUDING STATUS OF ANY CORRECTIVE ACTIONS NOT YET COMPLETED:

If additional room is needed or additional parameters were monitored, attach additional copies of the SWAR Appendix



L665-060326

2コリート) Environmental Enterprise Group, Inc. 220 North Knoxville

220 North Knoxville Russellville, Arkansas 72801 (479) 968-6767 Fax (479) 968-1956

$ \begin{array}{c c c c c c c c c c c c c c c c c c c $	Company Name:	ne:						Phone #:									ŀ	-		۲. Hd	PH: 7,0 @1540
Foad Russellville, AR 72801 (479) 890-6490 Fload Russellville, AR 72801 (479) 890-6490 The or Number: Personnel-signature(s): Personnel-signature(s): Personnel-signature(s): Date Time Eff Date Time Eff Date Time Eff Printed : Drandle Sample Matrix Personnel-signature(s): Drandle Sample Matrix D. Date Time Eff Sample Matrix D. Date Time Sample Matrix Sample Matrix D. Date Time Eff Sample Matrix D. Date Time Sample Matrix D. Date Time Sample Matrix D. Sample Matrix X X D. X<	JW Aluminu	Ē					<u> </u>	(479) 858	-6734											Temp:	6.9
Fload Russellville, AR 72801 (479) 890-6490 me or Number: Purchase Order #: Personnel Rignature(s): Purchase Order #: Diate Time $ei Personnel Rignature(s): Diate Time ei Printed : Diate Time ei Personnel Rignature(s): Diate Time ei Printed : Diate Time ei Personnel Rignature(s): Diate Time ei Printed : Diate Time ei ei Printed : Time ei ei ei Print X x X x X x X x ei Print V X x X x X x ei Print X x X x X x ei Print Y x X x X x ei Print$	Address:							⁻ ax #:						Q						By: B7	
Control Control Control Personnel/Signature(s): Personnel/Signature(s): Personnel/Signature(s): D Date Time Control Number D Date Time Containers On tainers SP Storado Containers Number Containers Storado Time D Date Time D Date Time D Date Number Storado Personad Storado	777 Tyler Ru	oad Rus	sellville,	, AR	72	801)	479) 890	-6490										 Laboratory		
ler Personnel-Signature(s): Printed: Personnel-Signature(s): Printed: Personnel-Signature(s): Printed: Personnel-Signature(s): Printed: Personnel-Signature(s): Printed: Personnel-Signature(s): Printed: Personnel-Signature(s): Printed: Personnel-Signature(s): Printed: Personnel-Signature(s): Printed: Personnel-Signature(s): Printed: Personnel-Signature(s): Printed: Personnel-Signature(s): Printed: Personnel-Signature(s): Printed: Personnel-Signature(s): Printed: Personnel-Signature(s): Printed: Personnel-Signature(s): Printed: Personnel-Signature(s): Printed: Personnel-Signature(s): Printed: Personnel-Signature(s): Printed: Personnel-Signature(s): Personnel-Signature(s): Personnel-Signature(s): Personnel-Signature(s): Printed: Personnel-Signature(s): Printed: Personnel-Signature(s): Printed: Personnel-Signature(s): Printed: Personnel-Signature(s): Printed: Personnel-Signature(s): Printed: Personnel-Signature(s): Printed: Personnel-Signature(s): Printed: Personnel-Signature(s): Printed: Personnel-Signature(s): Printed: Personnel-Signature(s): Printed: Personnel-Signature(s): Printed: Personnel-Signature(s): Printed: Personnel-Signature(s): Printed: Personnel-Signature(s): Printed: Personnel-Signature(s): Printed: Personnel-Signature(s): Printed: Personnel-Signature(s): Perso	Project Name	or Numb	er:					Jurchase (rder #:									-	Control		emarks
Personnel-Signature(s): Printed : $\mathcal{M}_{\mathcal{M}}$ Date Time $\widehat{\beta}_{ij}$ <td>Stormwater</td> <td></td> <td></td> <td></td> <td></td> <td></td> <td></td> <td></td> <td></td> <td></td> <td>a</td> <td></td> <td></td> <td></td> <td></td> <td></td> <td></td> <td></td> <td>Number</td> <td>detectio</td> <td>e riote special n limits below.)</td>	Stormwater										a								Number	detectio	e riote special n limits below.)
$\begin{array}{c c c c c c c c c c c c c c c c c c c $	Sampling Per	sonnel	ignature((s):					Printed :												
$ \begin{array}{ c c c c c c c c c c c c c c c c c c c$	Ц	1A	F						Bran	cler	F	3/16	e,t								
D. Date Time \vec{P}_{1} at \vec{z}_{1} as \vec{z}_{1} as \vec{z}_{1} and \vec{z}_{2} and \vec{z}_{2} and \vec{z}_{1} and \vec{z}_{2} and \vec{z}_{2} and \vec{z}_{1} and \vec{z}_{2}						Cont.Ty	be		Method	Prest	shred	Sar	nple N	Aatrix		1				- 2002	
$ \begin{array}{c c c c c c c c c c c c c c c c c c c $	Sample I.D.	Date	Time	.qmoJ				# of Containers	EONH			-					百吉				
$ \begin{array}{c c c c c c c c c c c c c c c c c c c $	Outfall 001	3/16/23	1540		×	×		÷			×	×			×				 0323188	_	
W W X X 0 K X N X N	Outfall 001	2			×	×		~	×		×	×				×			_		
$ \begin{array}{ c c c c c c c c c c c c c c c c c c c$	Outfall 001	7	7		×	×		0				×					×		Þ		
$\frac{d by:}{2 \int \mathcal{A} \mathcal{A} - \frac{d b}{2 \int \mathcal{A} \mathcal{A}} - \frac{d b}{2 \int \mathcal{A}} - \frac{d b}{2 \int$																	_				
$\frac{d by}{d b} = \frac{d b}{d b} =$																					
$\frac{d by:}{2} = \frac{d by:}{2 + 2} = \frac{d by:}{2} = \frac{d by:}{2/16/23} = \frac{d by:}{d f f f f f f f f f f f f f f f f f f f$																					
$\frac{d by:}{\sqrt{2}} = \frac{bate:}{\sqrt{2}} \frac{\text{Date:} (Lo^{2})}{3/(L/2)} \frac{\text{Time:} (Lo^{2})}{\frac{45 \times 40^{3} \text{f}}{8000}} \frac{\text{Relinquished by:}}{10000000000000000000000000000000000$																					
$\frac{1}{10000000000000000000000000000000000$	Relinquished b		N. C.	+	Ì				2		lime:	1000		inquis	shed t	Ner.	their	5	3	Time: 177	0
$\frac{1}{21 - 2 - 1} = \frac{1}{2 - $	Received by:	1an	1. 10		111	14.4.1	6		Date:		ime:			ceived		abora	tory:	ķ	 Date:	<u> <u>i</u> </u>	
		1011111	1-12	UUN	ma	Dinn			1011	2) B C		_	Ø	Y	1227	2		52.1.1.5		2
	Comments:													211	1						4.7



March 22, 2023 Control No. 274161 Page 3 of 4

JW Aluminum 777 Tyler Road Russellville, AR 72801

ANALYTICAL RESULTS

AIC No. 274161-1

Sample Identification: L665-060326 0323188 Outfall 001 16-Mar-2023 1540

Analyte		Result	RL	Units	Qualifier
Total Suspended Solids SM 2540 D 2015	Prep: 17-Mar-2023 1435 by 375	< 10 Analyzed: 20-M	10 ar-2023 1058 by 375	mg/l Batch: W82558	
Copper EPA 200.7	Prep: 21-Mar-2023 1223 by 328	< 0.01	0.01 ar-2023 1621 by 328	mg/l Batch: S53920	
Zinc EPA 200.7	Prep: 21-Mar-2023 1223 by 328	0.012 Analyzed: 21-M	0.01 ar-2023 1621 by 328	mg/l Batch: S53920	



March 22, 2023 Control No. 274161 Page 4 of 4

JW Aluminum 777 Tyler Road Russellville, AR 72801

DUPLICATE RESULTS

					RPD				
Analyte		AIC No.	Result	RPD	Limit	Preparation Date	Analysis Date	Dil	Qual
Total Suspended Solids		274158-1	< 10 mg/l			17Mar23 1435 by 375	20Mar23 1058 by 375	-	
	Batch: W82558	Duplicate	< 10 mg/l	0.00	20.0	17Mar23 1437 by 375	20Mar23 1058 by 375		

LABORATORY CONTROL SAMPLE RESULTS

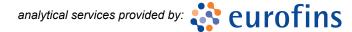
	Spike									
Analyte	Amount	%	Limits	RPD	Limit	Batch	Preparation Date	Analysis Date	Dil	Qual
Total Suspended Solids	2000 mg/l	93.3	80.0-120	_		W82558	17Mar23 1437 by 375	20Mar23 1058 by 375		
Copper	0.2 mg/l	96.0	85.0-115			S53920	21Mar23 1223 by 328	21Mar23 1536 by 328		
Zinc	0.2 mg/l	96.0	85.0-115			S53920	21Mar23 1223 by 328	21Mar23 1536 by 328		

MATRIX SPIKE SAMPLE RESULTS

		Spike							
Analyte	Sample	Amount	%	Limits	Batch	Preparation Date	Analysis Date	Dil	Qual
Copper	274162-1	0.2 mg/l	95.8	75.0-125	S53920	21Mar23 1223 by 328	21Mar23 1539 by 328		
	274162-1	0.2 mg/l	95.3	75.0-125	S53920	21Mar23 1223 by 328	21Mar23 1543 by 328		
	Relative Pe	rcent Difference:	0.457	20.0	S53920				
Zinc	274162-1	0.2 mg/l	99.1	75.0-125	S53920	21Mar23 1223 by 328	21Mar23 1539 by 328		
	274162-1	0.2 mg/l	100	75.0-125	S53920	21Mar23 1223 by 328	21Mar23 1543 by 328		
	Relative Pe	rcent Difference:	0.384	20.0	S53920				

LABORATORY BLANK RESULTS

				QC			
Analyte	Result	RL	LOQ	Sample	Preparation Date	Analysis Date	Qual
Total Suspended Solids	< 10 mg/l	10	10	W82558-1	17Mar23 1437 by 375	20Mar23 1058 by 375	
Copper	< 0.006 mg/l	0.006	0.01	S53920-1	21Mar23 1223 by 328	21Mar23 1533 by 328	
Zinc	< 0.005 mg/l	0.005	0.01	S53920-1	21Mar23 1223 by 328	21Mar23 1533 by 328	





220 North Knoxville Russellville, Arkansas 72801 Phone (479) 968-6767 Fax (479) 968-1956 www.eegonline.com

Client: JW Aluminum Date of Sample: 3/16/23 Time of Sample: 1540 Date Received: 3/16/23 Sample Collected From: Outfall 001 Sample Collected By: Brandon Talbert Sample Matrix: Storm Water Job Number:L665-060326Date of Report:3/23/23P.O. Number:Not GivenControl Number:0323188Sample I.D.:Outfall 001Delivered By:Brandon Talbert

ANALYSIS REPORT

Parameter	Init.	Date	Time	Concentration	Units	Method
pН	BT	3/16/23	1540	7.0		4500H+ *

QUALITY CONTROL

Parameter	Orig. Value	Dup. Value	Rel. % Difference
pН	6.38	6.37	0.16

All instruments have been calibrated on a daily basis. Each day, Quality Control procedures have been performed on 10% of all analysis.

* Approved by Standard Methods Committee, 2011.

nen

Br halt

Reviewed by

Reviewed by